

USA Potential

DIGITAL MAPPING TECHNIQUES 2015

The following was presented at DMT'15 (May 17-20, 2015 - Utah Geological Survey, Salt Lake City, UT)

The contents of this document are provisional


See Presentations and Proceedings from the DMT Meetings (1997-2015) http://ngmdb.usgs.gov/info/dmt/ This presentation explains how to use tools in an ArcGIS Online (AGOL) organizational account to create a simple web map and integrate it into a web Map Application that can be then viewed on the desktop or a mobile device.

For further information, please contact: Gordon Douglass Utah Geological Survey gdouglass@utah.gov 801-538-4810

Using Arc GIS Online (AGOL) Tools to Create Web Mapping Apps for Your Desktop or Mobile Device

Gordon Douglass Lead GIS Analyst Utah Geological Survey Geologic Hazards Program






UTAH GEOLOGICAL SURVEY

Two types of AGOL accounts:

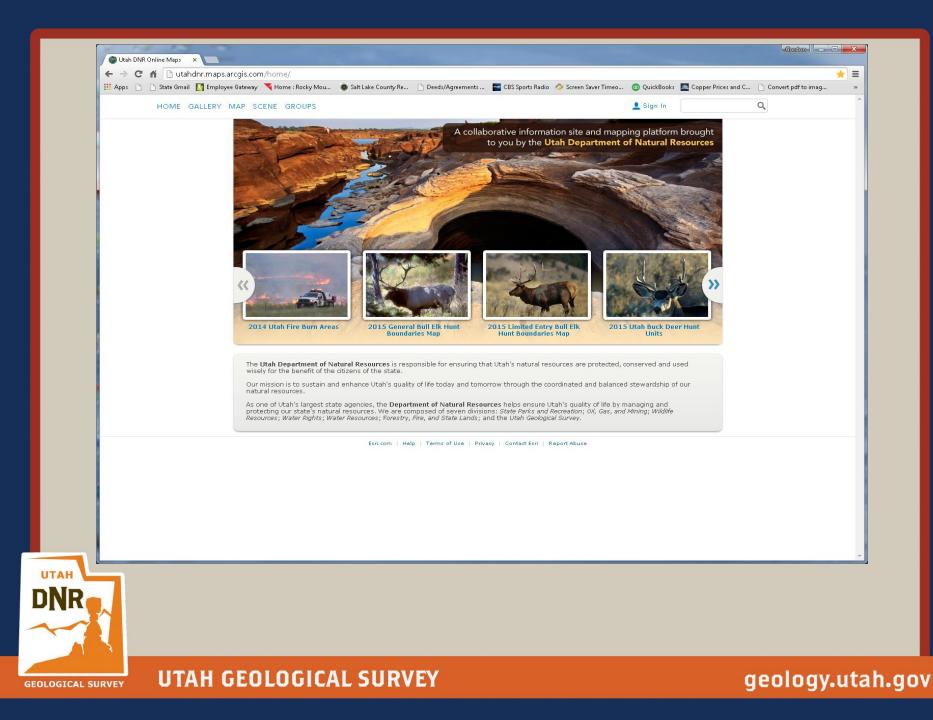
Personal – Limited functionality

Organization – Full functionality

https://www.arcgis.com/home/



UTAH GEOLOGICAL SURVEY



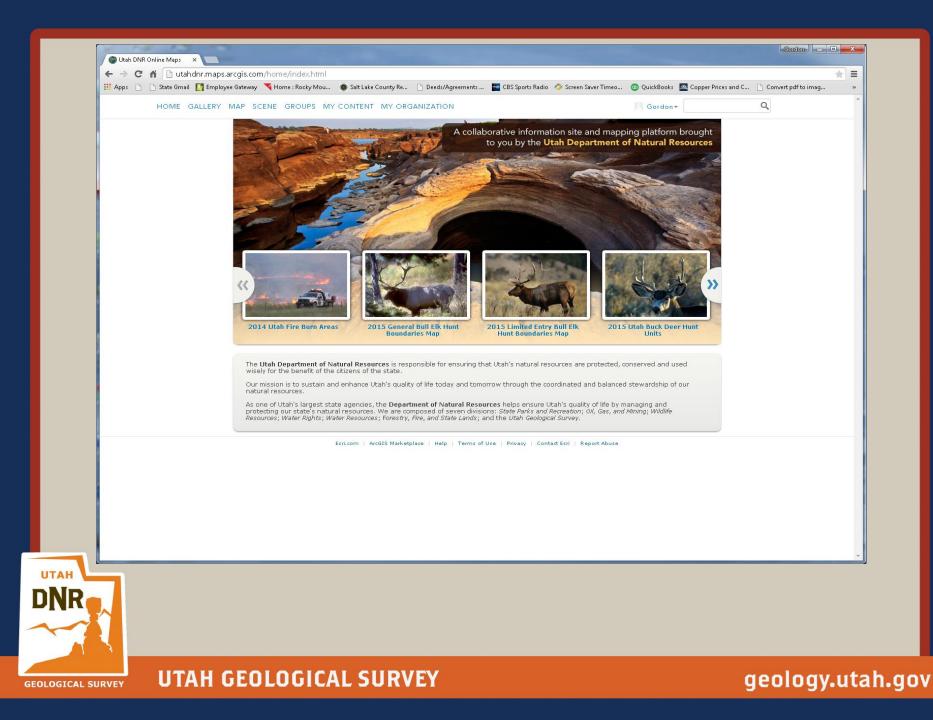
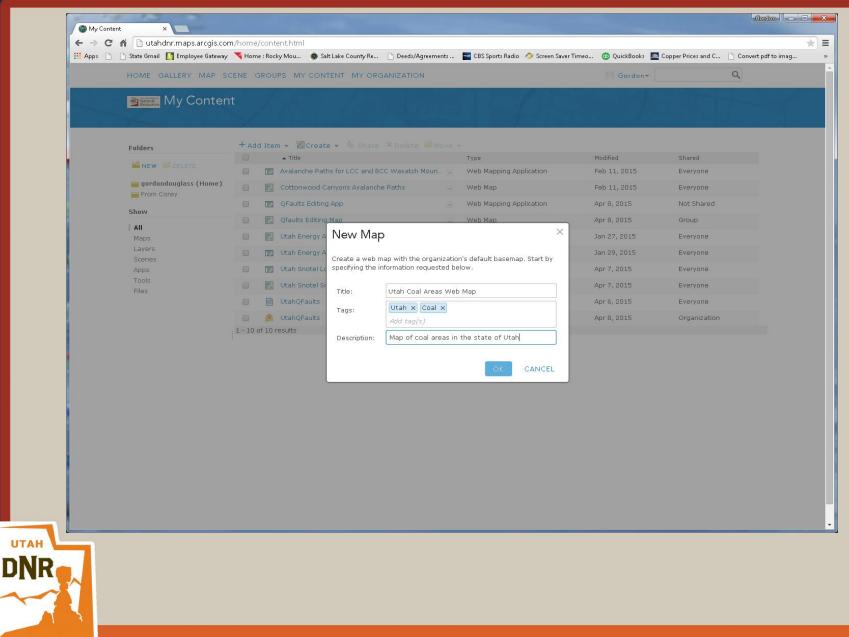


Image: The second se							
🖞 State Gmail 🛛 🚺 Employee Gateway	K Hom	e : Rocky Mou	💿 Salt Lake County Re 🗋 Deeds/Agreemer	nts	誓 CBS Sports Radio 🛛 🔷 Screen Saver Timeo.	💿 QuickBooks 🛛 🔼 Ci	opper Prices and C 📋 Convert pdf to in
HOME GALLERY MAP SO	CENE G	ROUPS MY	CONTENT MY ORGANIZATION			🕅 Gordon 🕶	Q
My Conten	t	1-1-					
	X						
Folders	+ Add	l Item 👻 🕅	Create 👻 端 Share 🗡 Delete 🖴 Mc	ove -			
		▲ Title			Туре	Modified	Shared
🖴 NEW 📑 DELETE		🔝 Avaland	he Paths for LCC and BCC Wasatch Moun		Web Mapping Application	Feb 11, 2015	Everyone
🚘 gordondouglass (Home) 🚍 From Corey		Cottonv	vood Canyons Avalanche Paths	•	Web Map	Feb 11, 2015	Everyone
🚘 From Corey		🔝 QFaults	Editing App		Web Mapping Application	Apr 8, 2015	Not Shared
Show		🔣 Qfaults	Editing Map	V	Web Map	Apr 8, 2015	Group
Show All Maps			Editing Map ergy Areas		Web Map Web Map	Apr 8, 2015 Jan 27, 2015	Group
All Maps Layers			ergy Areas				·
All Maps		Utah En	ergy Areas		Web Map	Jan 27, 2015	Everyone
All Maps Layers Scenes Apps Tools		Utah En	ergy Areas ergy Areas otel Location App		Web Map Web Mapping Application	Jan 27, 2015 Jan 29, 2015	Everyone Everyone
All Maps Layers Scenes Apps		Utah En	ergy Areas ergy Areas otel Location App otel Sites		Web Mapping Application	Jan 27, 2015 Jan 29, 2015 Apr 7, 2015	Everyone Everyone Everyone

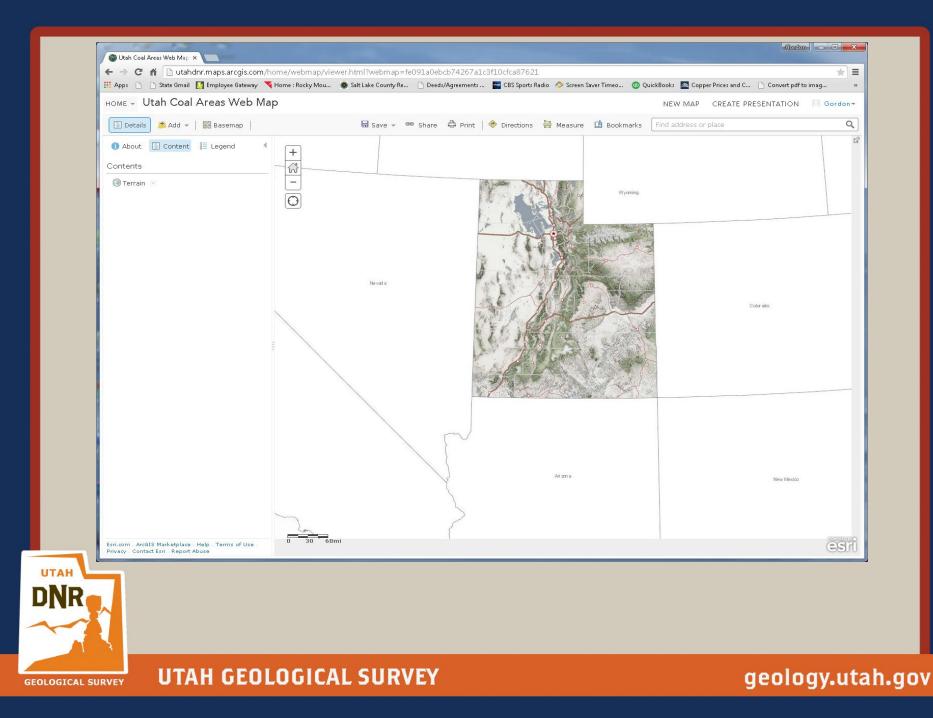


🕯 🗋 utahdnr.maps.arcgis.com	n/home,	/content.html					
🗅 State Gmail 🛛 🚺 Employee Gateway	🔫 Hom	e : Rocky Mou	🧶 Salt Lake County Re 🗋 Deeds/Agreeme	nts	📰 CBS Sports Radio 🛛 🔷 Screen Saver Timeo	💿 QuickBooks 🔼 C	Copper Prices and C 📋 Convert pdf to
HOME GALLERY MAP SC	ENE C	GROUPS MY	CONTENT MY ORGANIZATION			Gordon-	Q
My Conten	t	17A	T. Contras			ij	
Folders	+ Add]Create → 🍓 Share 🗡 Delete 🖴 M	ove -			
NEW MELETE			eature Layer ile Layer		Туре	Modified	Shared
INL W DELETE		🔲 Aval	CC and BCC Wasatch Moun.		Web Mapping Application	Feb 11, 2015	Everyone
		A	.pp •	T	treb happing Appleadon	100 11,2010	Everyone
🦀 gordondouglass (Home)		Cott M	.pp 🕨		Web Map	Feb 11, 2015	Everyone
🚘 gordondouglass (Home) 🚘 From Corey		Cott M	.pp 🕨			,	
		Cott M S QFaults	Avalanche Paths cene E Editing App	V	Web Map Web Mapping Application	Feb 11, 2015 Apr 8, 2015	Everyone Not Shared
From Corey		Cott M S QFaults	Avalanche Paths		Web Map	Feb 11, 2015	Everyone
From Corey		A Cott M S QFaults	Avalanche Paths cene E Editing App	V	Web Map Web Mapping Application	Feb 11, 2015 Apr 8, 2015	Everyone Not Shared
From Corey Show All Maps Layers		A Cott M S QFaults	pp • tap Avalanche Paths cene statiting App • Editing Map •	V	Web Map Web Mapping Application Web Map	Feb 11, 2015 Apr 8, 2015 Apr 8, 2015	Everyone Not Shared Group
From Corey Show All Maps Layers Scenes		A Cott QFaults Qfaults Utah Er	pp • tap Avalanche Paths cene statiting App • Editing Map •	V	Web Map Web Mapping Application Web Map Web Map	Feb 11, 2015 Apr 8, 2015 Apr 8, 2015 Jan 27, 2015	Everyone Not Shared Group Everyone
From Corey Show All Maps Layers		Cott M S QFaults QFaults Utah Er Utah Fr	Avalanche Paths cene S Editing App nergy Areas notel Location App		Web Map Web Mapping Application Web Map Web Mapping Application Web Mapping Application	Feb 11, 2015 Apr 8, 2015 Apr 8, 2015 Jan 27, 2015 Jan 29, 2015 Apr 7, 2015	Everyone Not Shared Group Everyone Everyone Everyone
From Corey Show All Maps Layers Scenes Apps		Cott M S QFaults QFaults Utah Er Utah Fr	Avalanche Paths cene s Editing App nergy Areas notel Location App notel Sites		Web Map Web Mapping Application Web Map Web Map Web Map Web Mapping Application	Feb 11, 2015 Apr 8, 2015 Apr 8, 2015 Jan 27, 2015 Jan 29, 2015	Everyone Not Shared Group Everyone Everyone





GEOLOGICAL SURVEY




Representational State Transfer (REST) service

Publicly consumable REST services are available via the web

Example:

http://mapserv.utah.gov/arcgis/rest/services



UTAH GEOLOGICAL SURVEY

← → C ⋒ 🗋 mapserv.utah.gov/arcgis/res								
🔛 Apps 🗅 🗋 State Gmail 🚺 Employee Gateway 🌂 H	Home : Rocky Mou 🛛 🔘	Salt Lake County Re	🗋 Deeds/Agreements	🗲 CBS Sports Radio	🔷 Screen Saver Timeo	😳 QuickBooks	점 Copper Prices and C	
ArcGIS REST Services Directory Home > services								Login <u>Get Toker</u>
								Help API Reference
Folder: /								
Current Version: 10.21								
View Footprints In: <u>ArcGIS.com Map</u>								
Folders: AddressEditor								
AddressEditor AerialPhotography_BlackWhite								
<u>AerialPhotography_Color</u>								
AerialPhotography_InfraRed AGRC								
BaseMaps								
• BBEcon								
Broadband CO2								
DEQEnviro								
Elevation								
<u>Geolocators</u> <u>IBIS</u>								
LtGovVotingDistricts								
• Print								
Roadkill ScannedMaps								
<u>SGID</u>								
Soe SurfaceWaterQuality								
UDSH								
<u>Utilities</u>								
Services:								
ACTSStatisticsViewer (MapServer)								
DEM (ImageServer) DNRLands (MapServer)								
 EnergyAreas (MapServer) 								
EnterpriseZones (MapServer)								
 <u>garfTrails</u> (MapServer) <u>Geometry</u> (GeometryServer) 								
Hava (MapServer)								
LandUsePlanning (MapServer) NTSIP (MapServer)								
OilGasMining (MapServer)								
Parcels (MapServer)								
- Di CC (Man Carrier)								

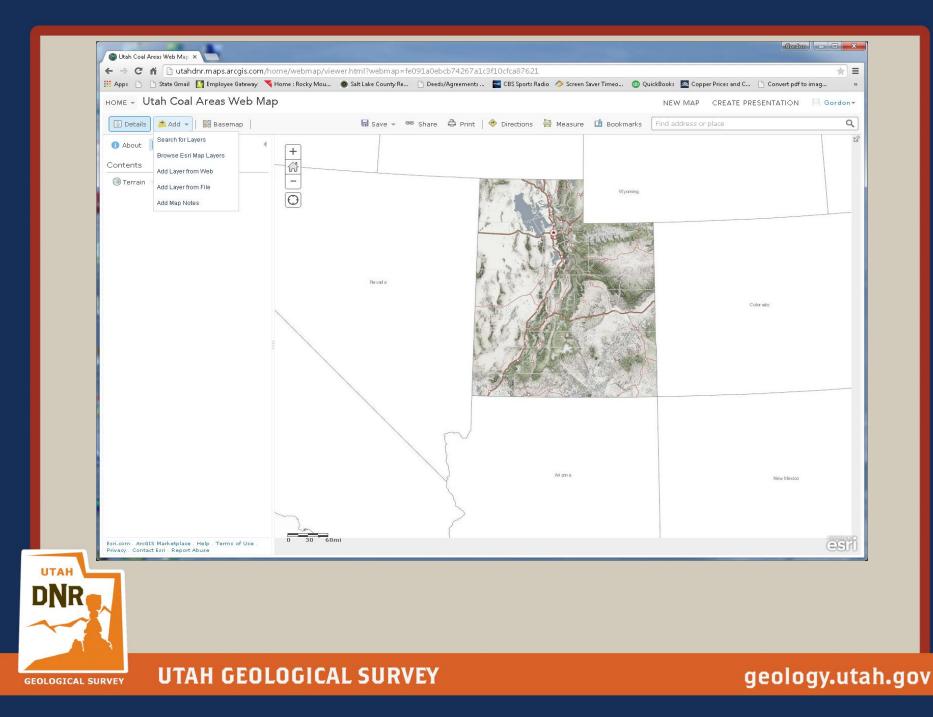
GEOLOGICAL SURVEY

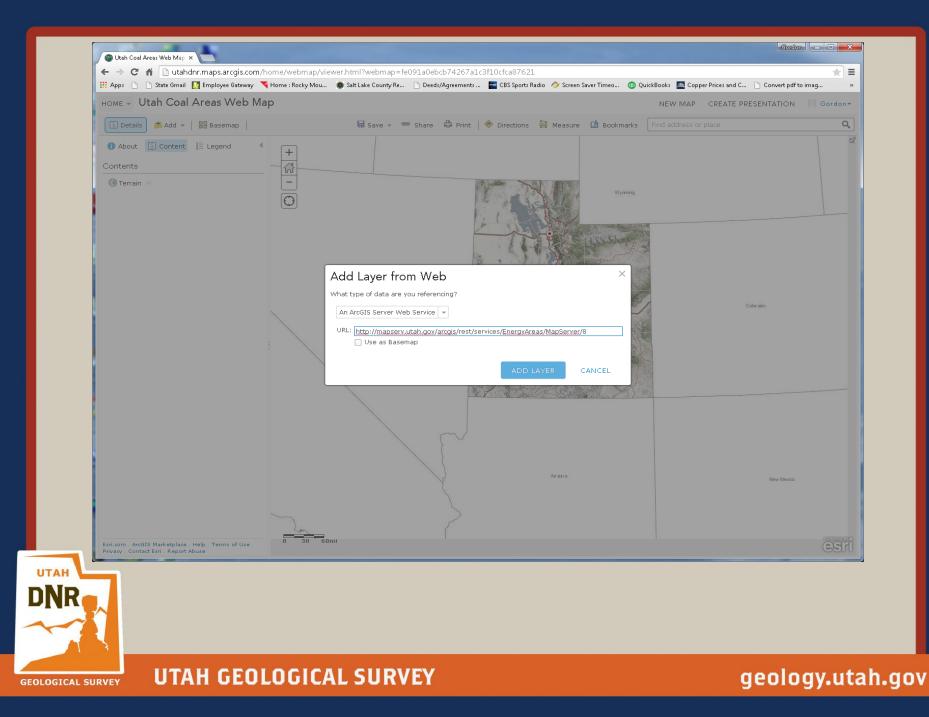
ArcGIS REST Services Directory
Home > services > EnergyAreas (MapServer) Help API Refer
JSON SOAP
EnergyAreas (MapServer)
View In: ArcGIS JavaScript ArcGIS.com Map Google Earth ArcMap ArcGIS Explorer
View Footprint In: ArcGIS.com Map
Service Description: Map of Energy Resources
Map Name: Layers
Legend
All Layers and Tables
Wind Turbines in Canyons (0)
 Geothermal Plants (1) Coal Mines (2) Geothermal Zones (3) Solar Zones (4) Oll Gas Fields (5) Wind Zones (6) Oll Gas Wells (7) Coal Fields (8) Transmission Lines for Energy (9) Counties (10)
Description:
Copyright Text:
Spatial Reference: 26912 (26912)
Single Fused Map Cache: false
Initial Extent:
XMin: 45971.70035762788 YMin: 4338733.848501696 XMax: 855556.3196423724 YMax: 4681513.2055 Spatial Reference: 26912 (26912)
Full Extent:
XMin: 228583.4299999997 YMin: 4094743.900000004

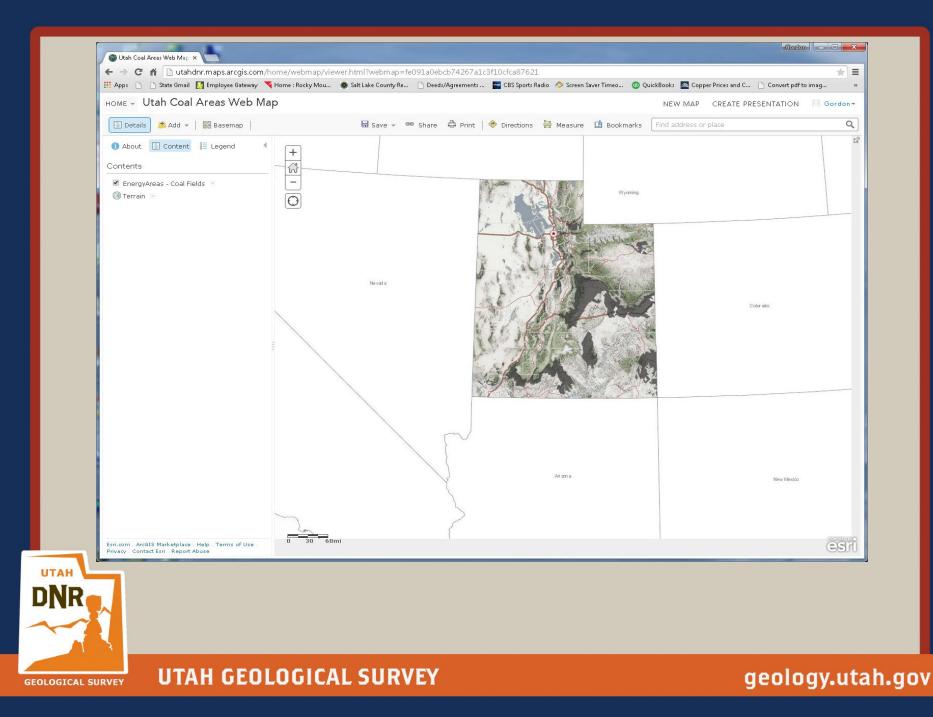
GEOLOGICAL SURVEY UTAH GEOLOGICAL SURVEY

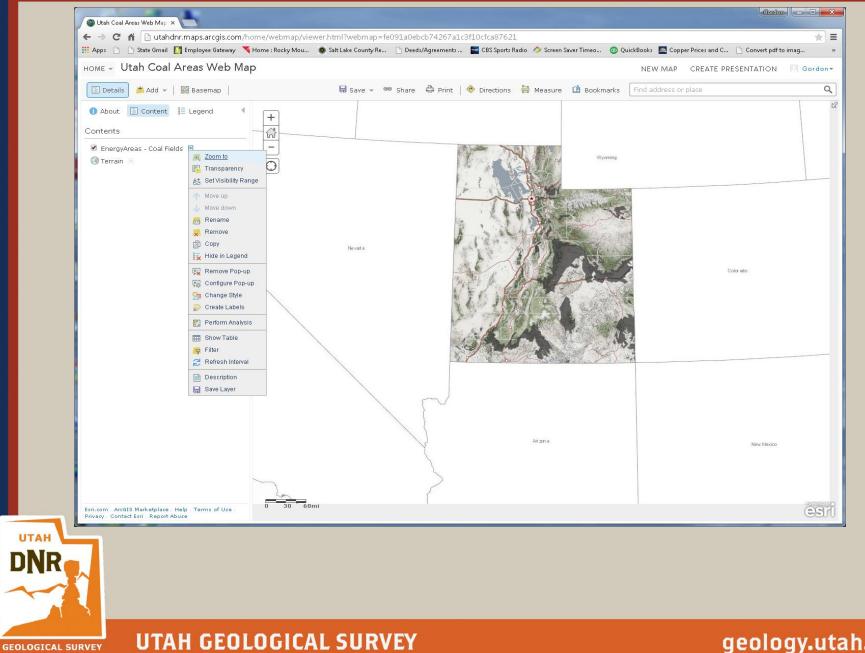
🏥 Apps 📄 🗋 State Gmail 🚺 Employee Gateway 🥆 Home : Rocl	/ Mou 💿 Salt Lake County Re	🗋 Deeds/Agreements	🔣 CBS Sports Radio 🕖	🔷 Screen Saver Timeo	😳 QuickBooks 🛛 🔼 Co	opper Prices and C 🕒 Conv	ert pdf to ima
ArcGIS REST Services Directory						<u>!</u>	<u>oqin Get</u>
<u>Home</u> > <u>services</u> > <u>EnergyAreas (MapServer)</u> > <u>Coal</u>	Fields					Help	API Ref
JSON							
Layer: Coal Fields (ID: 8)							
Name: Coal Fields							
Display Field: KMDA_NAME							
Type: Feature Layer							
Geometry Type: esriGeometryPolygon							
Description:							
Definition Expression: N/A							
Copyright Text:							
Default Visibility: true							
MaxRecordCount: 1000							
Supported Query Formats: JSON, AMF							
Min Scale: 0							
Max Scale: 0							
Supports Advanced Queries: true							
Supports Statistics: true							
Has Labels: false							
Can Modify Layer: false							
Can Scale Symbols: false							
Use Standardized Queries: true							
Extent:							
XMin: 243377.5999999963 YMin: 4099001 XMax: 673878.5 YMax: 4552045 Spatial Reference: 26912 (26912)							
Drawing Info:							
Renderer:							

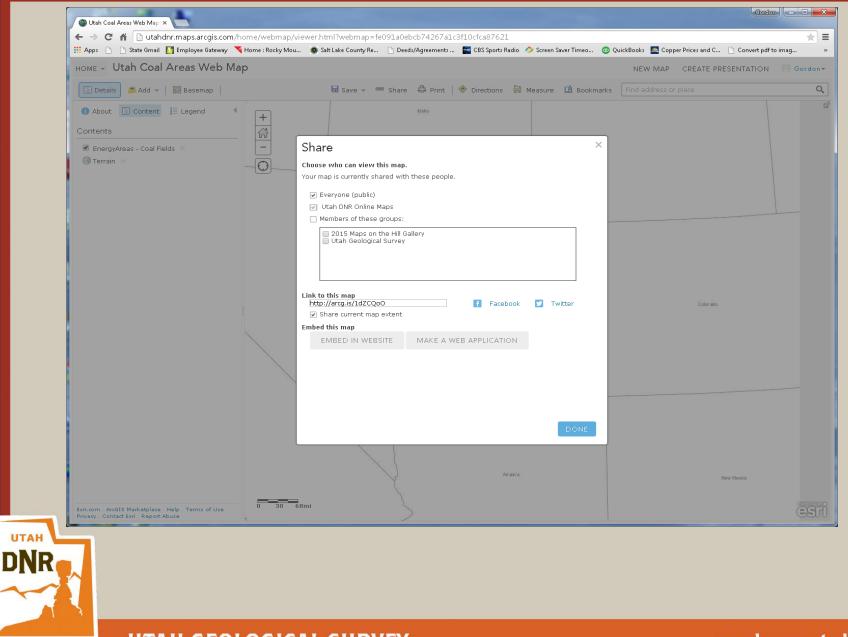
GEOLOGICAL SURVEY











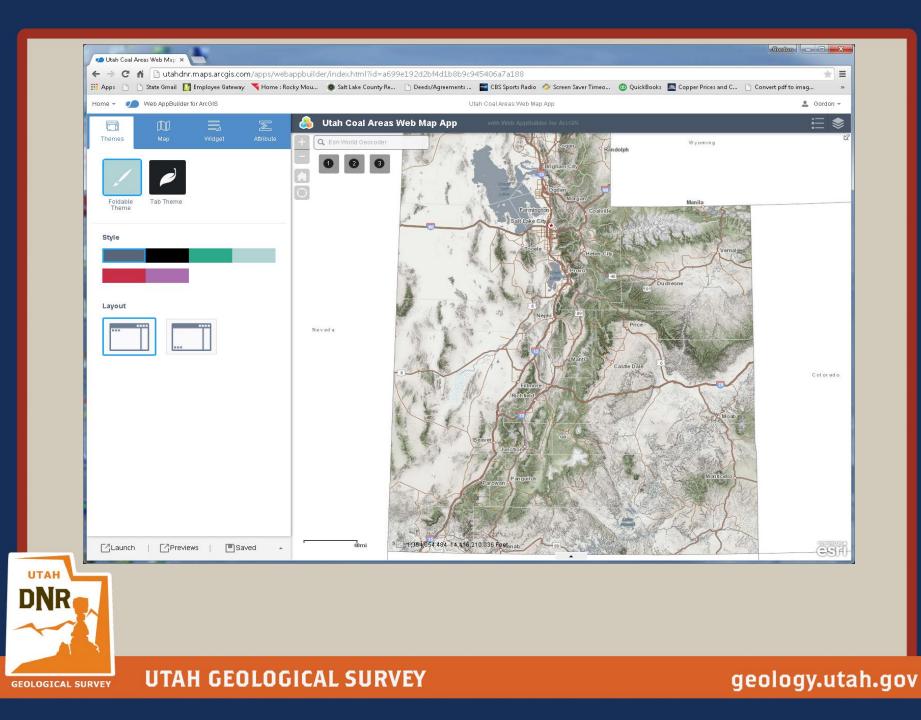
GEOLOGICAL SURVEY UTAH GEOLOGICAL SURVEY

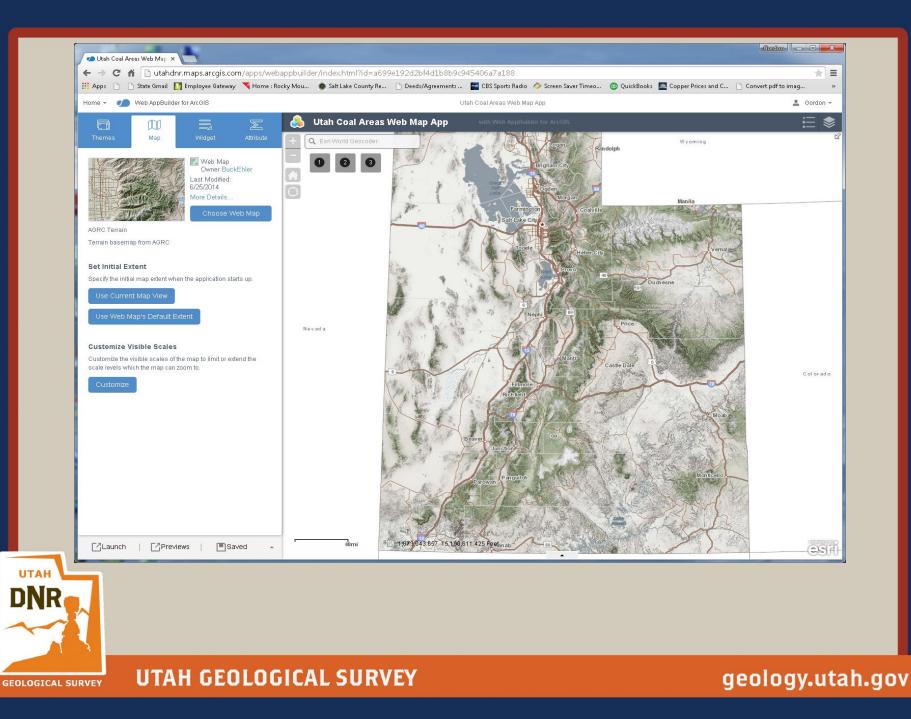
C 🖍 🗋 utahdnr.maps.arcgis.com							
🗋 🗋 State Gmail 🚺 Employee Gateway	🔫 Hon	ne : Rocky Mou	. 🔘 Salt Lake County Re 🗋 Dee	ds/Agreements	🔚 CBS Sports Radio 🛛 🔷 Screen Saver	Timeo 💿 QuickBooks 🙇 C	opper Prices and C 📋 Convert pdf to imag
HOME GALLERY MAP SC	CENE	GROUPS M	IY CONTENT MY ORGANIZA	TION		🕅 Gordon-	Q
My Conten	t	17					
Folders			🛾 Create 🗸 🖏 Share 🗡 Del		~		
Sev Several Se			Feature Layer Tile Layer		Туре	Modified	Shared
		🔽 Aval.	App C and BCC Wass Using a Template	itch Moun	Web Mapping Application	Feb 11, 2015	Everyone
🚘 gordondouglass (Home) 🚘 From Corey		Cott		Builder	Web Map	Feb 11, 2015	Everyone
From Corey			Scene ts Editing App		Web Mapping Application	Apr 8, 2015	Not Shared
		Una Qraui					
Show			s Editing Map		Web Map	Apr 8, 2015	Group
Show All Maps		Qfault			Web Map Web Map		Group Everyone
All		Qfault	s Editing Map	Y		Apr 8, 2015	
All Maps Layers Scenes		Qfault Qfault Utah C	s Editing Map Coal Areas Web Map Energy Areas		Web Map	Apr 8, 2015 May 12, 2015 Jan 27, 2015	Everyone
All Maps Layers		Qfault Utah C Utah E Utah E Utah E	s Editing Map Coal Areas Web Map Energy Areas Energy Areas		Web Map Web Map Web Mapping Application	Apr 8, 2015 May 12, 2015 Jan 27, 2015 Jan 29, 2015	Everyone Everyone Everyone
All Maps Layers Scenes Apps		Qfault Qfault Utah C Utah C Utah E Utah E Utah E Utah E	Energy Areas Energy Areas Energy Areas Energy Areas	V V V	Web Map Web Map Web Mapping Application Web Mapping Application	Apr 8, 2015 May 12, 2015 Jan 27, 2015 Jan 29, 2015 Apr 7, 2015	Everyone Everyone Everyone Everyone
All Maps Layers Scenes Apps Tools		Qfault Qfault Utah C Utah C Utah E Utah E Utah E Utah E	s Editing Map Coal Areas Web Map Energy Areas Energy Areas Shotel Location App Shotel Sites		Web Map Web Map Web Mapping Application	Apr 8, 2015 May 12, 2015 Jan 27, 2015 Jan 29, 2015	Everyone Everyone Everyone

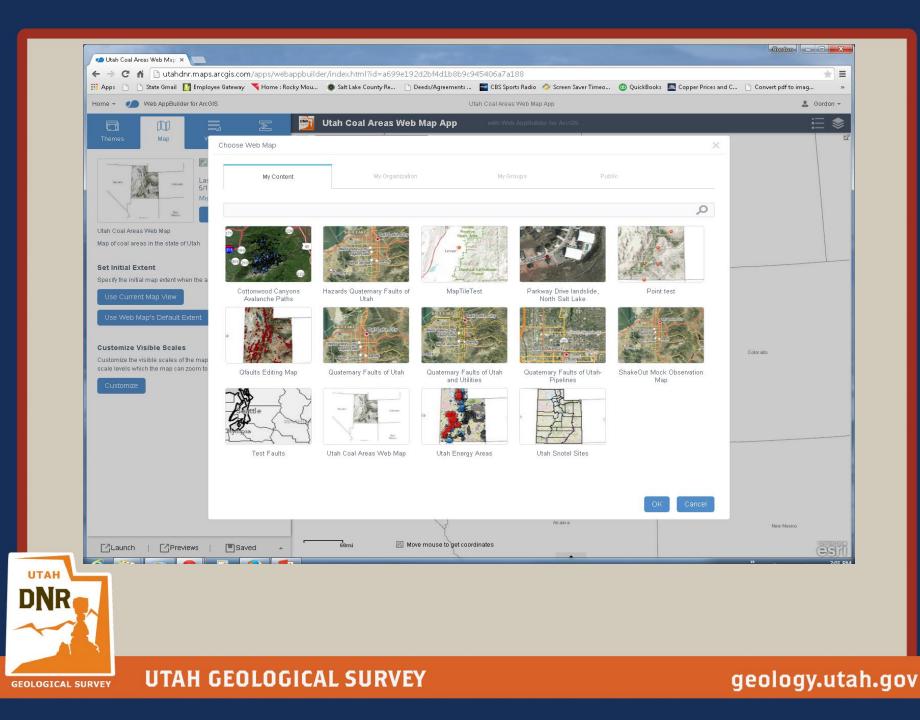


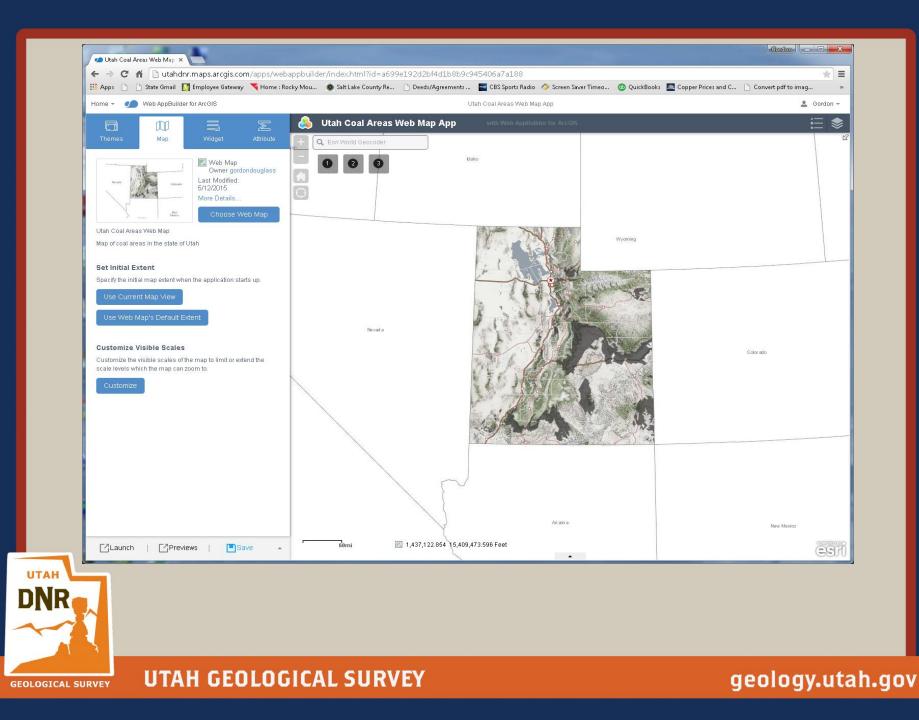
Normal Addition Create + & Column Column Yes Medical Shared If the Column If the Create + & Column Yes Medical Shared Shared If the Column If the Create + & Column Yes Medical Shared Shared If the Column If the Column If the Column Yes Medical Shared If the Column If the Column If the Column Yes Medical Shared If the Column If the Column If the Column Yes Web Map: Feb 11, 2015 Everyone If the Column If the Column If the Column Yes Yes Map: If the Column Yes Map: If the Column If the Column If the Column Yes Map: If the Column Yes Yes If the		Home : Kocky Mou Salt Lake County Re	🕒 Deeds/Agreements 🛛 🔤 CBS Sports Radio 🔌 Screen Saver T SANIZATION	meo 🥶 QuickBooks 📉	Copper Prices and C Convert pdf
Image: Status Image: Title Type Modified Shared Image: Status <td< th=""><th>My Conten</th><th>t</th><th></th><th></th><th></th></td<>	My Conten	t			
From Corey Image: Column dud carly dis Astandade Pails Web Map Peb 11, 2015 Peb 11, 2015 Peb 11, 2015 Show Image: Column dud carly dis Astandade Pails Web Mapping Application Apr 8, 2015 Not Shared All Image: Column dud carly dis Astandade Pails Web Map Apr 8, 2015 Group Maps Image: Column dud carly dis Astandade Pails Web Mapping Application Apr 8, 2015 Group Layers Image: Column dud carly dis Astandade pails Web Mapping Application Apr 8, 2015 Everyone Scenes Image: Column dud carly dis Astandade below. Create an application by using Web AppBuilder. Start by specifying the information requested below. Jan 29, 2015 Everyone Tools Image: Column application Title: Utah Coal Areas Web Map Appl Apr 7, 2015 Everyone Title: Utah Coal Areas Web App for coal areas in Utah Apr 6, 2015 Everyone Apr 6, 2015 Everyone Apr 6, 2015 Everyone		Title	Туре		
Show					
All Maps I Utah Coal Are New Web Mapping Application May 12, 2015 Everyone Layers I Utah Energy Create an application by using Web AppBuilder. Start by specifying the information requested below. Jan 27, 2015 Everyone Apps I Utah Snotel Lt Title: Utah Coal Areas Web Map Appl Jan 29, 2015 Everyone I Utah Snotel Lt Files I Utah Snotel S Apr 7, 2015 Everyone I Utah Snotel S I Utah Snotel S Add tag(s) Apr 7, 2015 Everyone I Utah QFaults I Utah QFaults Description: Web app for coal areas in Utah Apr 6, 2015 Everyone	Show				
Layers Image: Utab Energy A Scenes Image: Utab Energy A Apps Image: Utab Energy A Tools Image: Utab Sontel Ls Files Image: Utab Sontel Ls Image: Utab Sontel Ls Image: Utab Sontel Ls Image: Utab Coal Areas Web Map App Apr 7, 2015 Image: Utab Coal Areas Web Map App Apr 8, 2015 Image: Utab Coal Areas Web Map App I Apr 6, 2015 Image: Utab Coal Areas Web Map App I Apr 6, 2015 Image: Utab Coal Areas Web Map App I Apr 6, 2015 Image: Utab Coal Areas Web Map App I Apr 6, 2015 Image: Utab Coal Areas Web Map App I Apr 6, 2015 Image: Utab Coal Areas Web Map App I Apr 6, 2015					
Apps Importantion requested below. Jan 29, 2015 Everyone Tools Importantion requested below. Jan 29, 2015 Everyone Files Importantion requested below. Apr 7, 2015 Everyone Importantion requested below. Title: Utah Coal Areas Web Map Appl Apr 7, 2015 Everyone Importantion requested below. Title: Utah Coal Areas Web Map Appl Apr 7, 2015 Everyone Importantion requested below. Tags: Importantion requested below. Apr 7, 2015 Everyone Importantion requested below. Importantion requested below. Importantion requested below. Apr 7, 2015 Everyone Importantion requested below. Importantion requested below. Importantion requested below. Apr 7, 2015 Everyone Importantion requested below. Importantion requested below. Importantion requested below. Apr 8, 2015 Organization Importantion requested below. Importantion requested below. Importantion requested below. Importantion requested below. Importantingeneticonted below. Importantion reques		🔲 🔳 Utah Energy A		Jan 27, 2015	Everyone
Files Ittle: Utah Sontel Lt Title: Utah Coal Areas Web Map App Apr 7, 2015 Everyone Utah Sontel S Ittle: Utah X Coal X Apr 7, 2015 Everyone Utah Apr 7, 2015 Everyone Apr 7, 2015 Everyone Utah Apr 7, 2015 Everyone Apr 7, 2015 Everyone Utah Apr 7, 2015 Everyone Apr 7, 2015 Everyone Utah Apr 7, 2015 Everyone Apr 7, 2015 Everyone Utah Apr 7, 2015 Everyone Apr 7, 2015 Everyone Utah Apr 7, 2015 Everyone Apr 7, 2015 Everyone Utah Apr 7, 2015 Everyone Apr 7, 2015 Everyone Utah Apr 7, 2015 Everyone Apr 8, 2015 Organization Utah Apr 6, 2015 Everyone Apr 6, 2015 Everyone	Apps			Jan 29, 2015	Everyone
Image: Utah X [Coal X] Add tag(s) Apr 8, 2015 Organization Image: Image: Add tag(s) Apr 6, 2015 Everyone Image: UtahQFaults Description: Web app for coal areas in Utah Apr 6, 2015 Everyone		Title:	Utah Coal Areas Web Map App		
UtahQFaults Description: Web app for coal areas in Utah Apr 6, 2015 Everyone		Tags:			
1 - 11 of 11 results		UtahQFaults Description:		Apr 6, 2015	Everyone
			<u>OK</u> CANCEL		

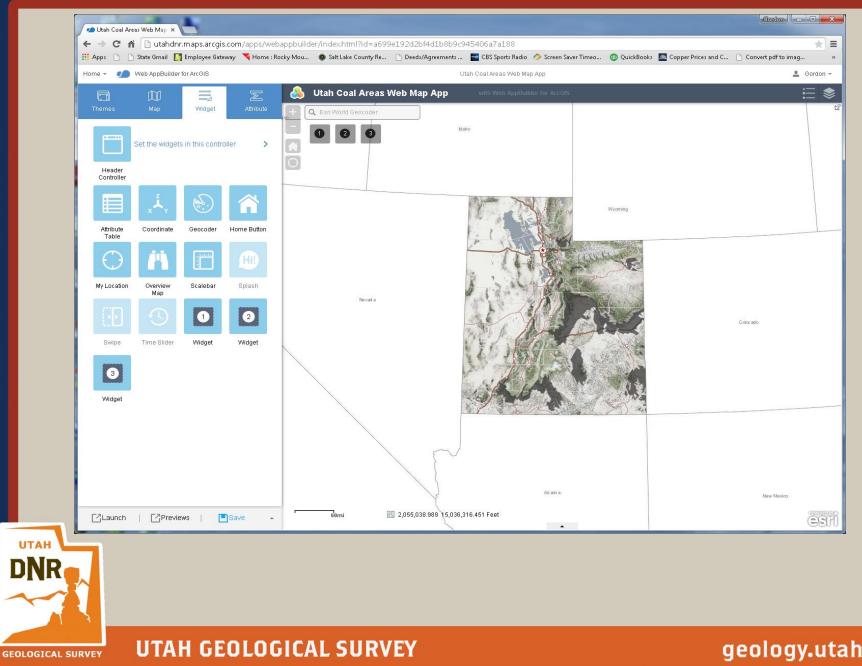
GEOLOGICAL SURVEY

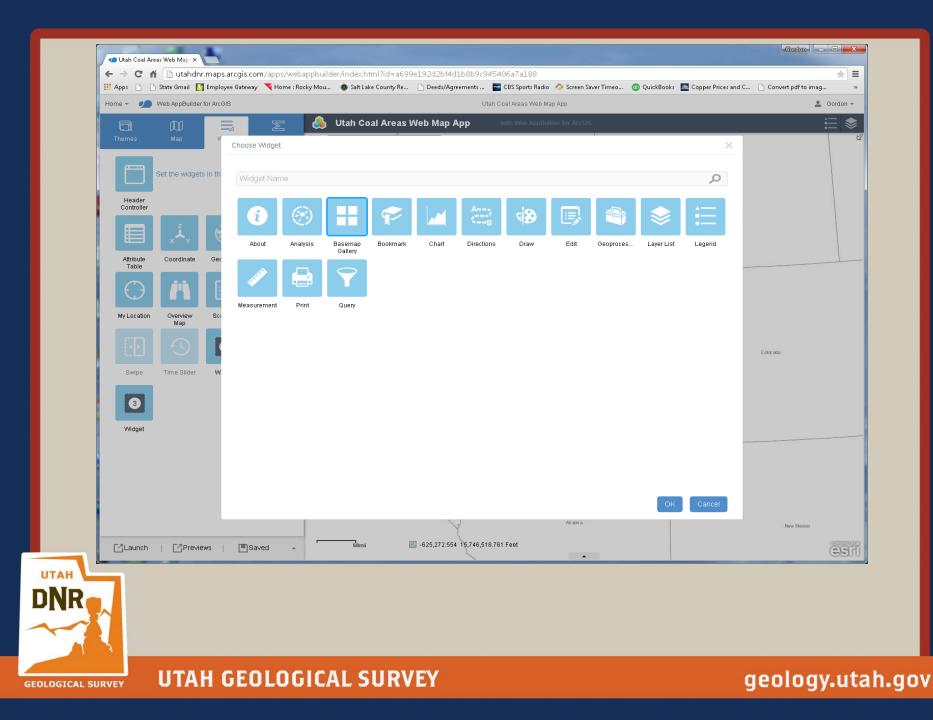


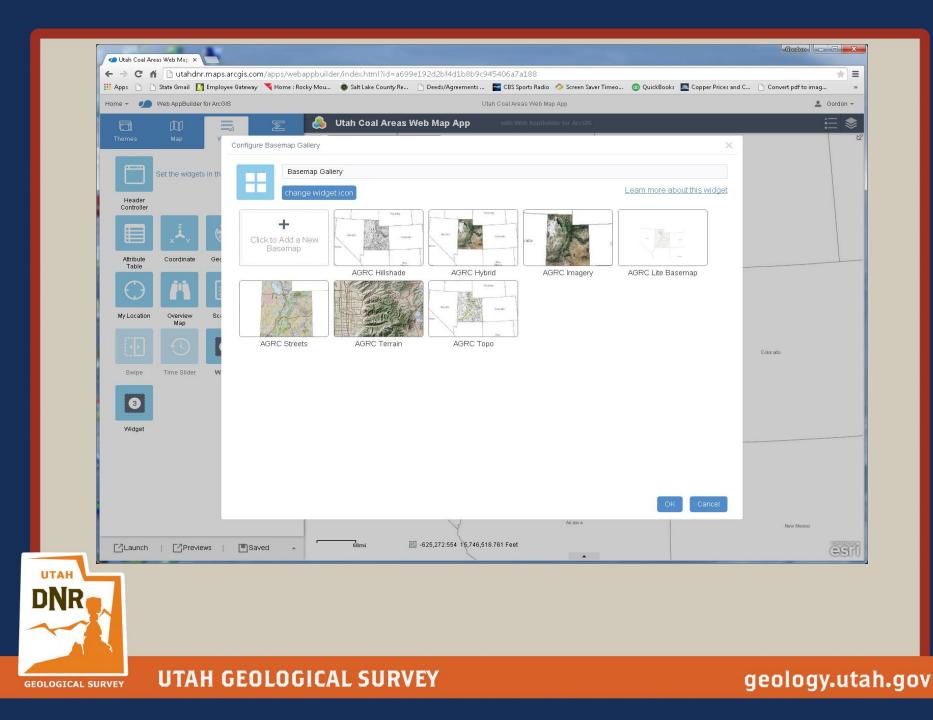


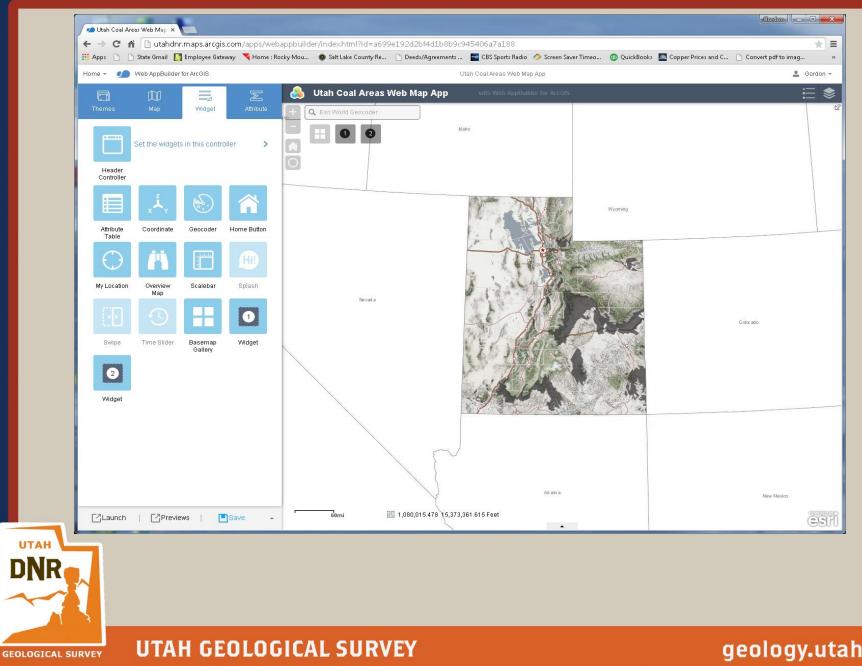


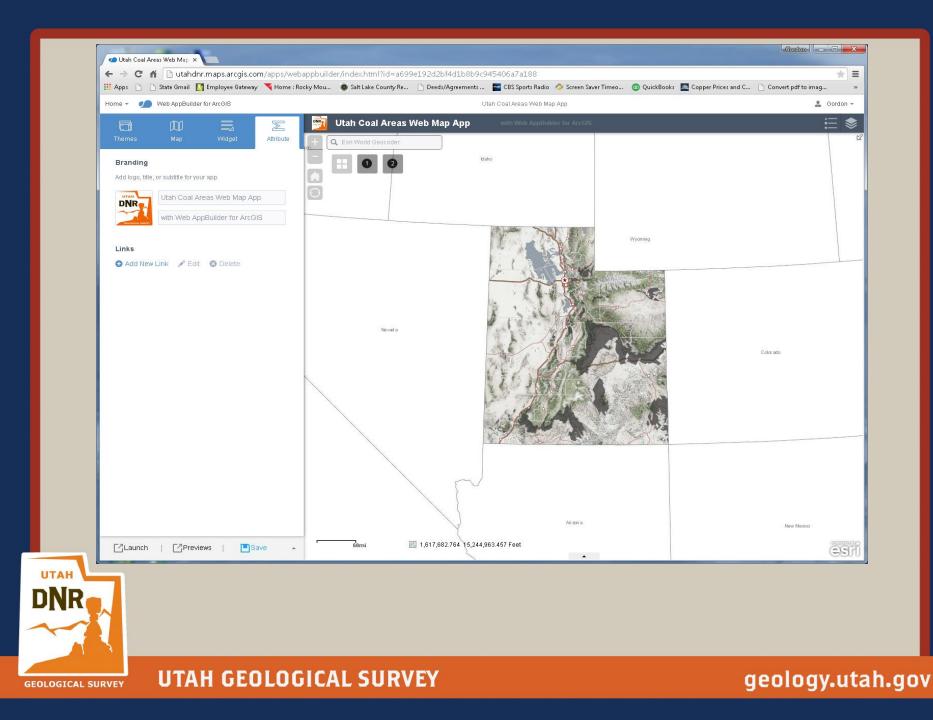


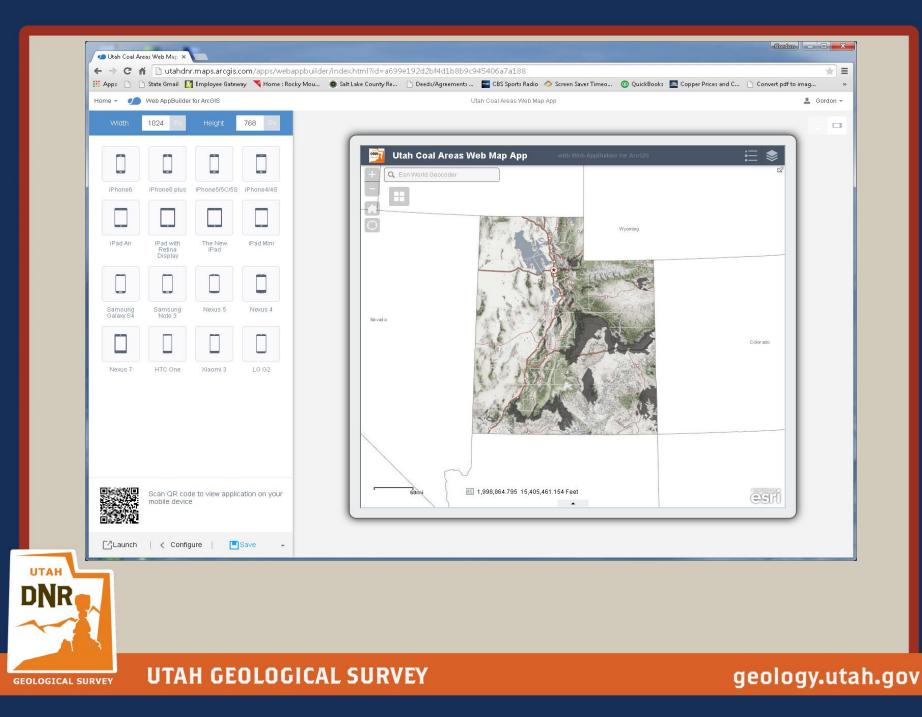


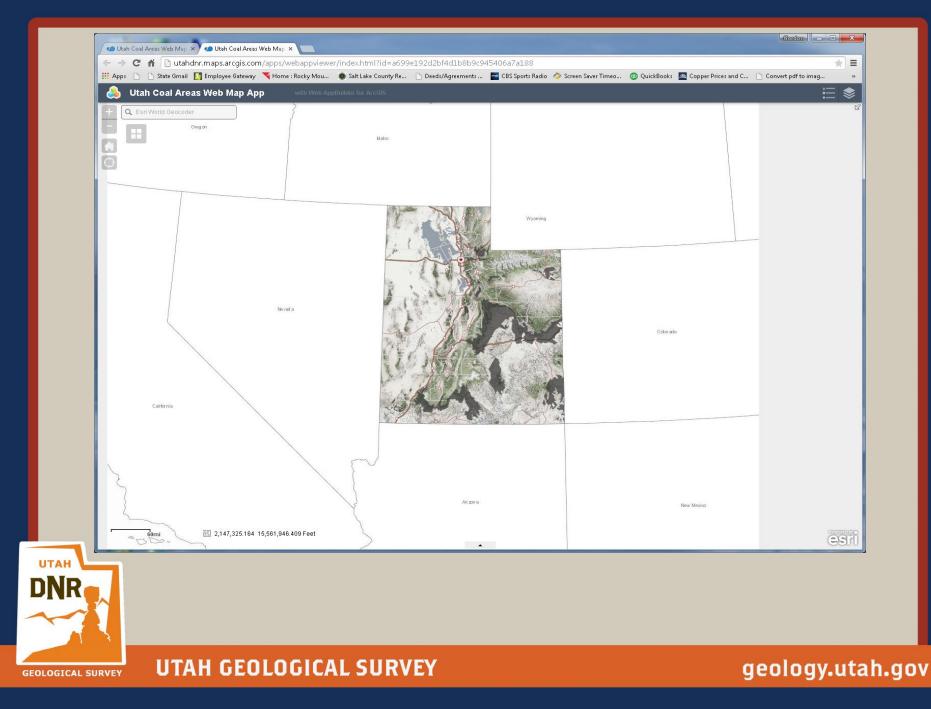


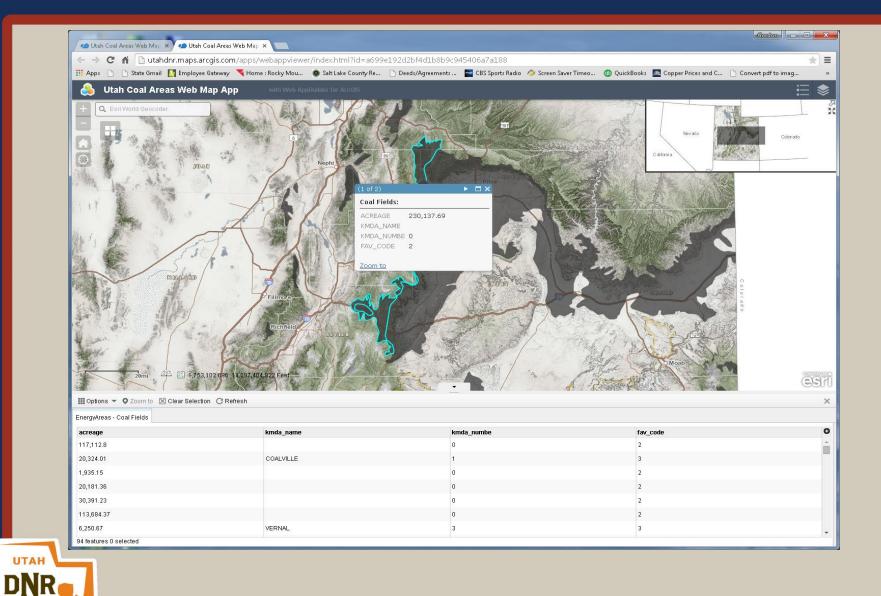












📄 State Gmail 🔣 Employee Gateway		e/content.html				
	🔫 Hom	ne : Rocky Mou 💿 Salt Lake County Re 🗋 Deeds/Agreement	ts	🔚 CBS Sports Radio 🛛 🔷 Screen Saver Timeo.	💿 QuickBooks 🙇 C	opper Prices and C 🗋 Convert pdf to im
HOME GALLERY MAP SCI	ENE (GROUPS MY CONTENT MY ORGANIZATION			🖳 Gordon 🕶	Q,
My Content	20					
	11					
Folders	+ Ad	dd Item → 🔀 Create → 🐁 Share 🗡 Delete 🖴 Mo	ve -		Modified	Shared
🖴 NEW 📑 DELETE		Avalanche Paths for LCC and BCC Wasatch Moun		Type Web Mapping Application	Feb 11, 2015	Everyone
🚘 gordondouglass (Home)		Cottonwood Canyons Avalanche Paths		Web Map	Feb 11, 2015	Everyone
🚘 From Corey		QFaults Editing App		Web Mapping Application	Apr 8, 2015	Not Shared
		Cfaults Editing Map	-	Web Map	Apr 8, 2015	Group
Maps		🛐 Utah Coal Areas Web Map		Web Map	May 12, 2015	Everyone
Layers Scenes		🔝 Utah Coal Areas Web Map App	T	Web Mapping Application	May 12, 2015	Not Shared
Apps		💽 Utah Energy Areas		Web Map	Jan 27, 2015	Everyone
Tools Files		🔝 Utah Energy Areas	-	Web Mapping Application	Jan 29, 2015	Everyone
1105		🔝 Utah Snotel Location App	¥	Web Mapping Application	Apr 7, 2015	Everyone
		💽 Utah Snotel Sites		Web Map	Apr 7, 2015	Everyone
		UtahQFaults		Service Definition	Apr 6, 2015	Everyone



	IAreas Web Map ×	
	Cuta i all'i amplosia (gi scotti) i fotti e tretta i all'internationale ao 99919202014010805(3410805) State Gmail 🚺 Employee Gateway 🌂 Home : Rocky Mou 💿 Salt Lake County Re 🗋 Deeds/Agreements 😭 CBS Sports Radio 🔗 Screen Saver Timeo 😳 QuickBooks 🔤 Copper Prices	
	HOME GALLERY MAP SCENE GROUPS MY CONTENT MY ORGANIZATION	٩
	Utah Coal Areas Web Map App	
	Web app for coal areas in Utah Web Mapping Application by gordondouglass Last Modified: May 12, 2015 (0 ratings, 5 views, 0 downloads) Facebook Twitter OPEN - Share × DELETE M Share ×	
	Description Share the item(s) with: Image: Construction of the item (s) with:	
	Properties 2015 Maps on the Hill Gallery URL http://utahdnr.maps.arcgis.com/apps/webapr Code Attachment Utah Coal Areas Web Map App Download Purpose API	
	Shared with The item is not shared. Tags Utah, Coal Credits OK Size 838 KB Delete Protection Disabled Extent Credits	
	Comments (0)	
	Add a Comment	
	PUBLISH COMMENT	
EOLOGICAL SURVEY	UTAH GEOLOGICAL SURVEY	geology.utah.go

		Gordon 🗖 🗖
	🖌 🗋 utahdnr.maps.arcgis.com/home/item.html?id=a699e192d2bf4d1b8b9c945406a7a188 🗅 State Gmail 🚺 Employee Gateway 🌂 Home : Rocky Mou 💿 Salt Lake County Re 🗋 Deeds/Agreements 🎬 CBS Sports Radio 🔗 Screen Saver Timeo 💿 QuickBooks 🔤 Copper P	Prices and C Price
	Utah Coal Areas Web Map App	
	Web app for coal areas in Utah Web Mapping Application by gordondouglass Last Modified: May 12, 2015 Green Corrections Structure OFEN Corrections Starse Share Corrections Move Corrections Starse Move Corrections Sta	
	Description	
	Properties	
	URL http://utahdnr.maps.arogis.com/apps/webappviewer/index.html?id=a699e192d2bf4d1b8b9c945406a7a188 Code Attachment Utah Coal Areas Web Map App Download Purpose	
	Comments (0) 🛚	
	Add a Comment	
	PUBLISH COMMENT	
R		
CAL SURVEY	UTAH GEOLOGICAL SURVEY	geology.


.gov

Web AppBuilder for ArcGIS (DeveloperEdition)

Download and install on local machine

Must be running Internet Information Services

Used to create custom widgets and themes



UTAH GEOLOGICAL SURVEY

Questions/Comments ?

Thanks!



UTAH GEOLOGICAL SURVEY