

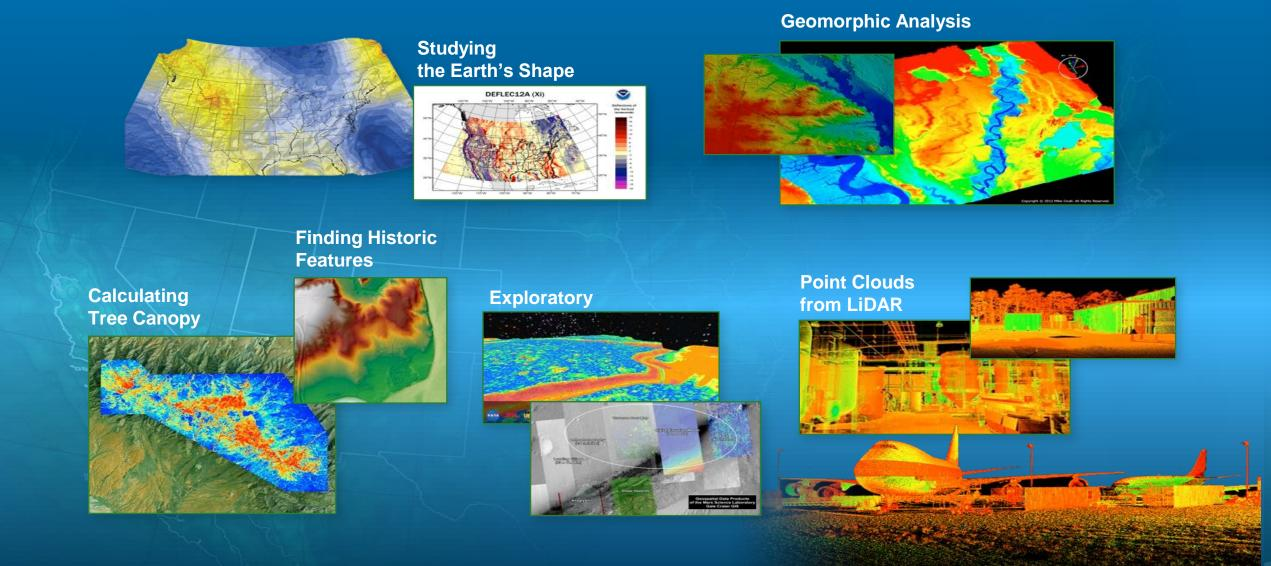


# ArcGIS: A Platform for Point Cloud Processing

Larry Batten – Account Manager (BLM, USGS)


### **Your Mission is Our Mission**

Support for Deepening Analytic Expertise



### **Your Mission is Our Mission**

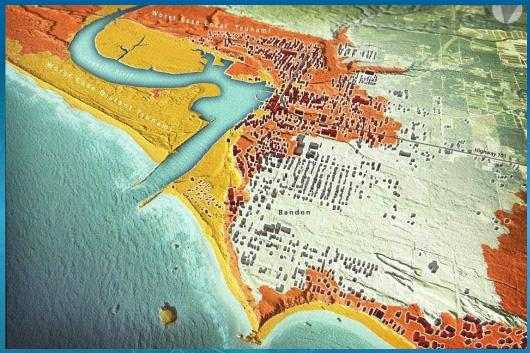
Support for Management and Preparedness



### **Your Mission is Our Mission**

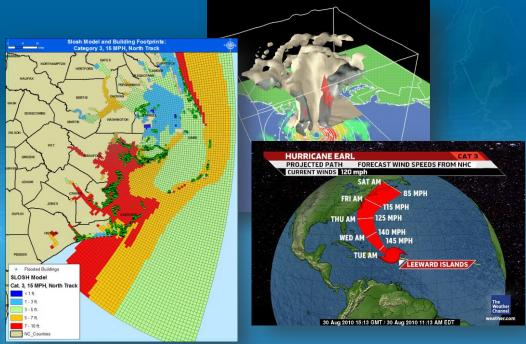
Support for Disaster Mitigation

#### Potential tsunami inundation: Bandon, Oregon




Data courtesy of DOGAMI

#### **Hurricane Preparations**







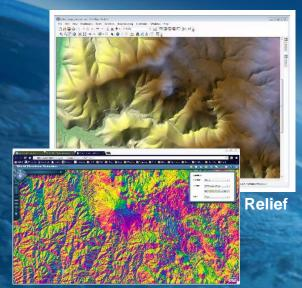


## Laser Scanning is Opening a World of Applications

Point Clouds require a new generation of capabilities to maximize their use

#### **Elevation:**

**Aspect** 

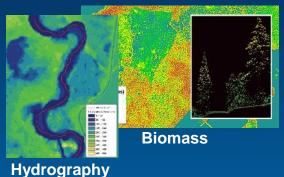


#### **Facilities:**

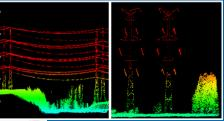


Infrastructure

**Environment:** 



3D Features:



Utilities



**Transportation** 

Point Clouds are a transformation

#### **Enhanced Elevation Data Has Direct Cost Benefits**

Conservative Estimate of total annual cost benefit of \$1.2 Billion

Rank	Functional Area	Benefit
1	Flood Risk Management	\$294,706,000
2	Infrastructure and Construction Management	\$206,212,000
3	Natural Resources Conservation	\$159,225,000
4	Agriculture and Precision Farming	\$122,330,000
5	Water Supply and Quality	\$85,288,000
6	Wildfire Management-Planning and Response	\$75,700,000
7	Geologic Resource Assessment and Hazard Mitigation	\$51,750,000
8	Forest Resources Management	\$43,949,000
9	River and Stream Resource Management	\$38,422,000
10	Aviation Navigation and Safety	\$35,000,000

Source: USGS & Dewberry (2012), 'National Enhanced Elevation Assessment'

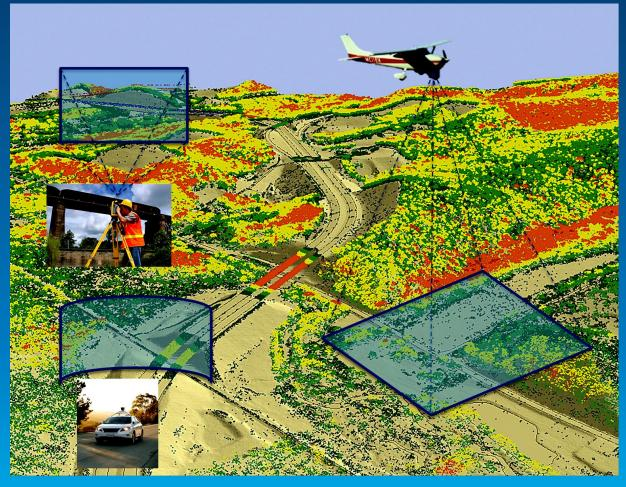
Total Potential Benefit of over \$13 billion/year

## **Encompassing Multiple Collection Strategies**

Integrated data management is as fundamental as analysis tools



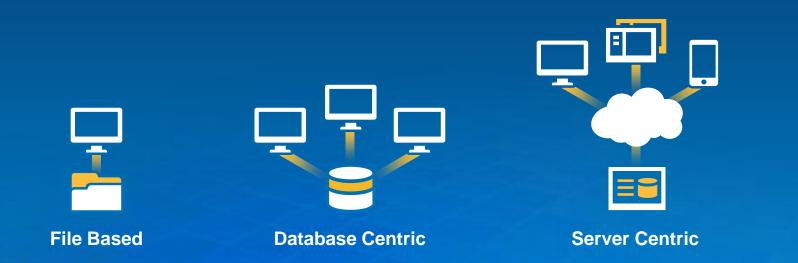
- Wide variety of collection parameters
- Over, on, and under 360 Degree Field of View
- High resolution, high density data collection
- Combined with other sensors, especially imagery



A versatile, economical, and accurate remote sensing resource

## **ArcGIS Supports Multiple Implementation Patterns**

**Leveraging Common Computing Architecture** 



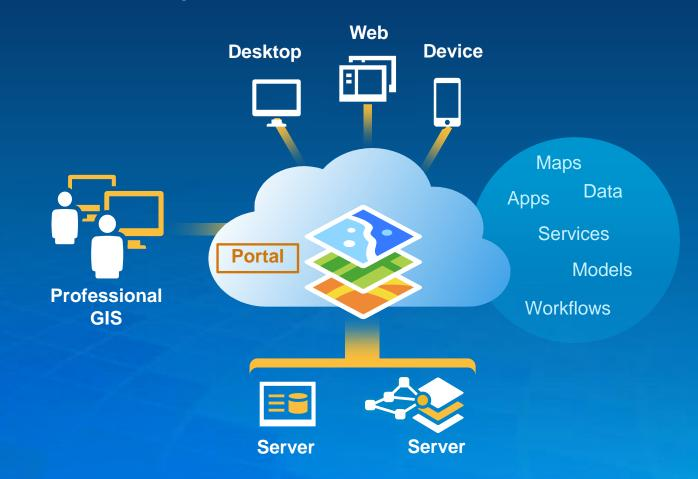



#### **ArcGIS Provides a Platform**

A comprehensive environment for point cloud solutions

#### **Enabling:**

- ContentManagement
- Access
- Sharing
- Collaboration
- Apps





### The Advantage of ArcGIS

**Enabling technologies maximize Point Cloud processing** 

Analytics

Content Management



- Shared Data Model
- Data Discovery
- Rapid Access
- Services



- Integration with GIS
- Dynamic Processing
- Workflow Manager
- Partner Technology

Sharing & Collaboration

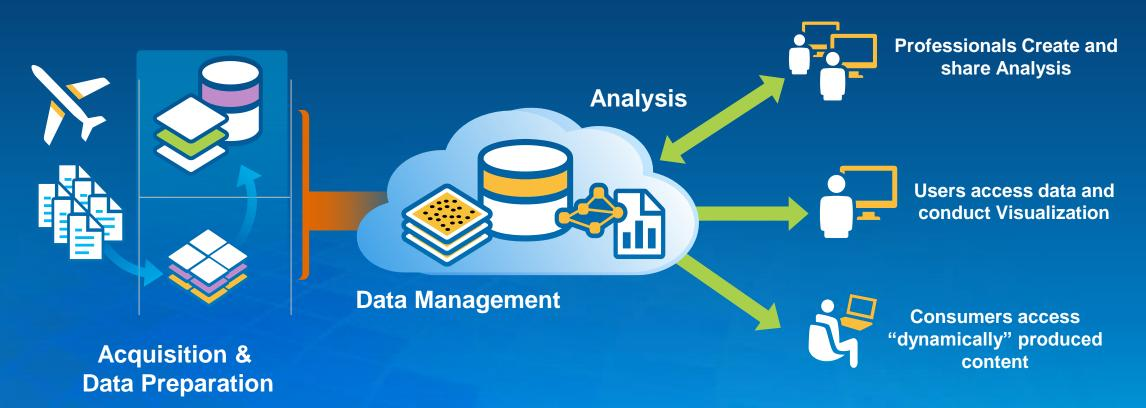


- Web & Cloud
- Maps & Apps
- User Mashups

#### **An End-to-End Workflow for Point Clouds**

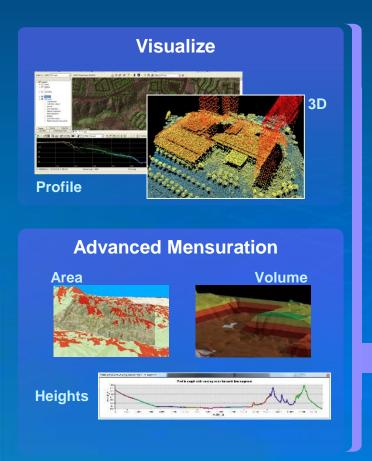
Tightly integrated functional segments facilitate multiple processing chains


#### **Collaboration & Sharing**



### **Visualization & Analytics**

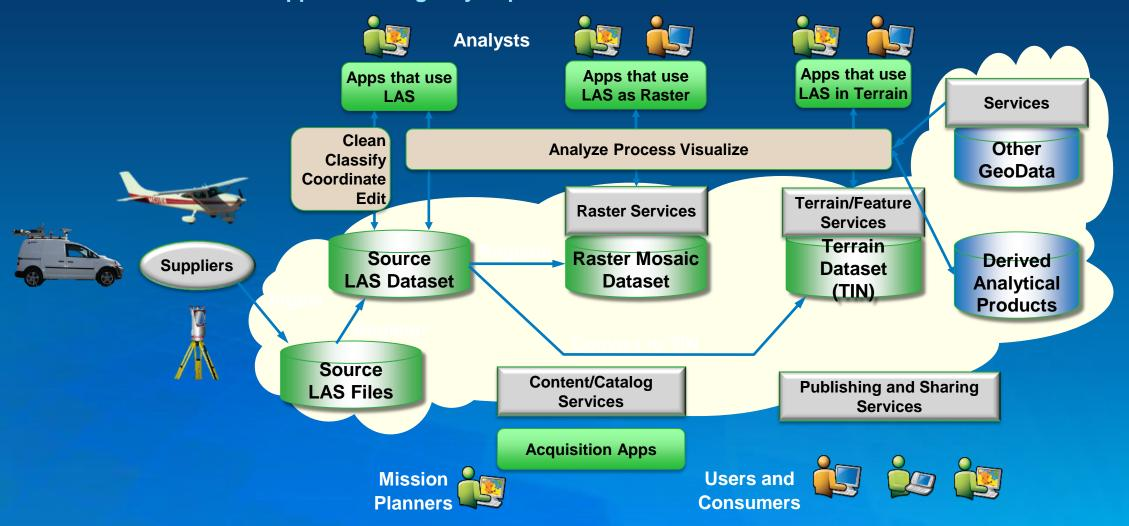
Four categories of analysis tools result in thousands of derived products





## **Extending Beyond the Enterprise**

**Proven Architectures Support Inter-Agency Implementations** 



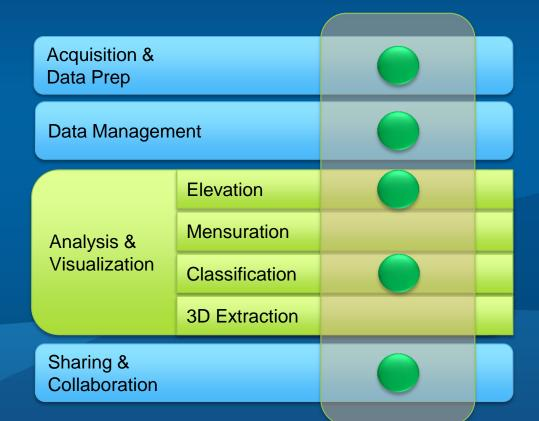
## **Cross Cutting Technical Capabilities**

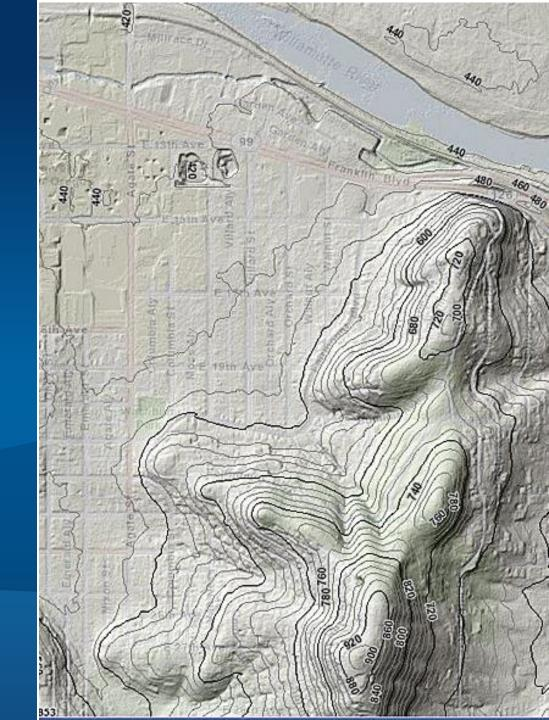
Data Prep, Management, and Sharing remain consistent while Analysis varies based on solution requirements

		Topography	Hydrography	Facilities	Forestry	
Acquisition & Data Prep						
Data Management						
	Elevation					
Analysis &	Mensuration					
Visualization	Classification					
	3D Extraction					
Sharing & Collaboration						

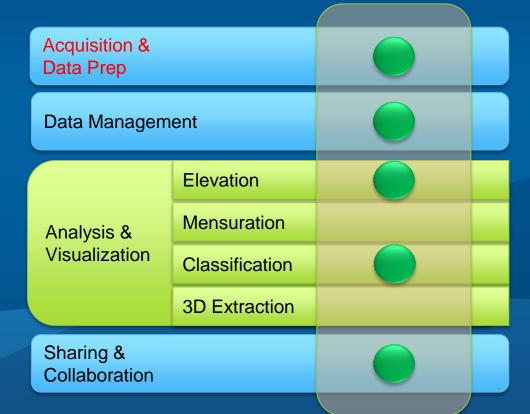
#### Example


# **Elevation to Support Hydrography**





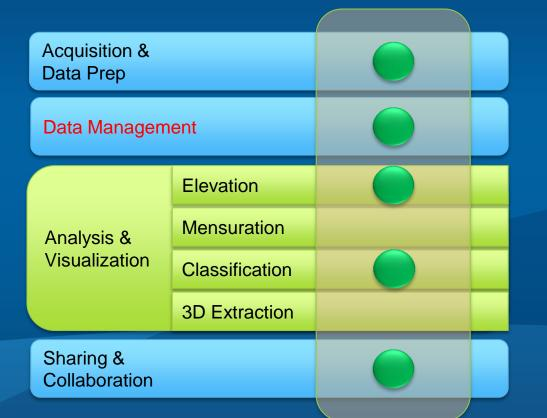
# Acquisition & Data Preparation





#### Step 2

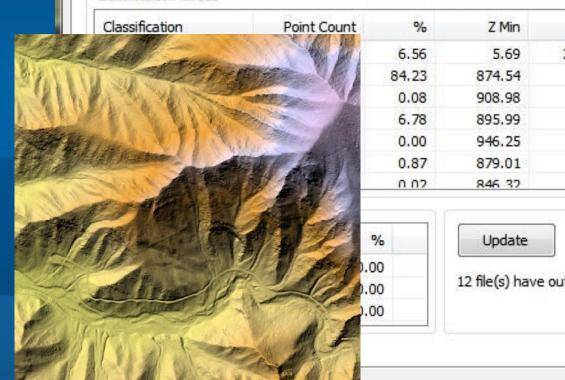
## **Data Management**



#### LAS Dataset Properties


General	LAS Files	Surface Constraints		Statistics	XY Coor	dinate Syster	m
Return	ns						
Retur	rn	Point Count		%	Z Min	Z Max	
Unkn	own	11	0.0	00	5.69	950.91	
First		36,180,279	92.9	95 8	881.05	2201.62	1
Secon	nd	2,542,750	6.5	53 8	379.61	982.54	
Third		200,592	0.5	52 8	346.32	960.71	
Fourt	th	1,458	0.0	00 8	866.13	927.98	
Last		36,181,300	92.9	95	5.69	2201.62	١.
er 1		00.000.400		·n .		2224 62	

#### Classification Codes

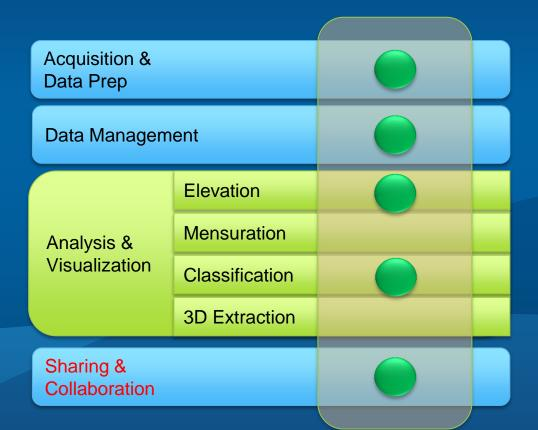


# **Analysis & Visualization**

Acquisition & Data Prep Data Management Elevation Mensuration Analysis & Visualization Classification 3D Extraction Sharing & Collaboration



# Sharing & Collaboration





pen 🔻 Detai

Elevation Reviewer - example web application (Silverlight)

Example web application for exploring the World Elevation services, including tools (e.g. profile) and example controls of server-side functionality. Requires Microsoft Silverlight plugin to be installed on user's web browser

Web Mapping Application by esri

Last Modified: June 17, 2013

(0 ratings, 0 comments, 1,461 views)



Open ▼ Details

World Digital Terrain Model (DTM)

Digital terrain model (DTM) of ground surface heights. The ground heights are based on multiple sources. Heights are orthometric (sea level = 0), and water bodies are approximated to nominal water heights.

Imagery by esri

Last Modified: April 22, 2012

(0 ratings, 0 comments, 1,173 views)



pen ▼ Details

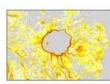
World Elevation DTM Hillshade

Hillshaded surface image created from the World Digital Terrain Model (DTM) of ground surface heights.

Imagery by esri

Last Modified: March 23, 2012

AAAAA (0 ratings, 0 comments, 562 views)



en 🔻 Details

World Elevation Slope Map

Surface slope created from the World Digital Terrain Model (DTM) and rendered with color to indicate the relative steepness, and flat terrain shown in gray.

Imagery by esri Last Modified: August 1, 2013

(1 rating, 0 comments, 533 views)



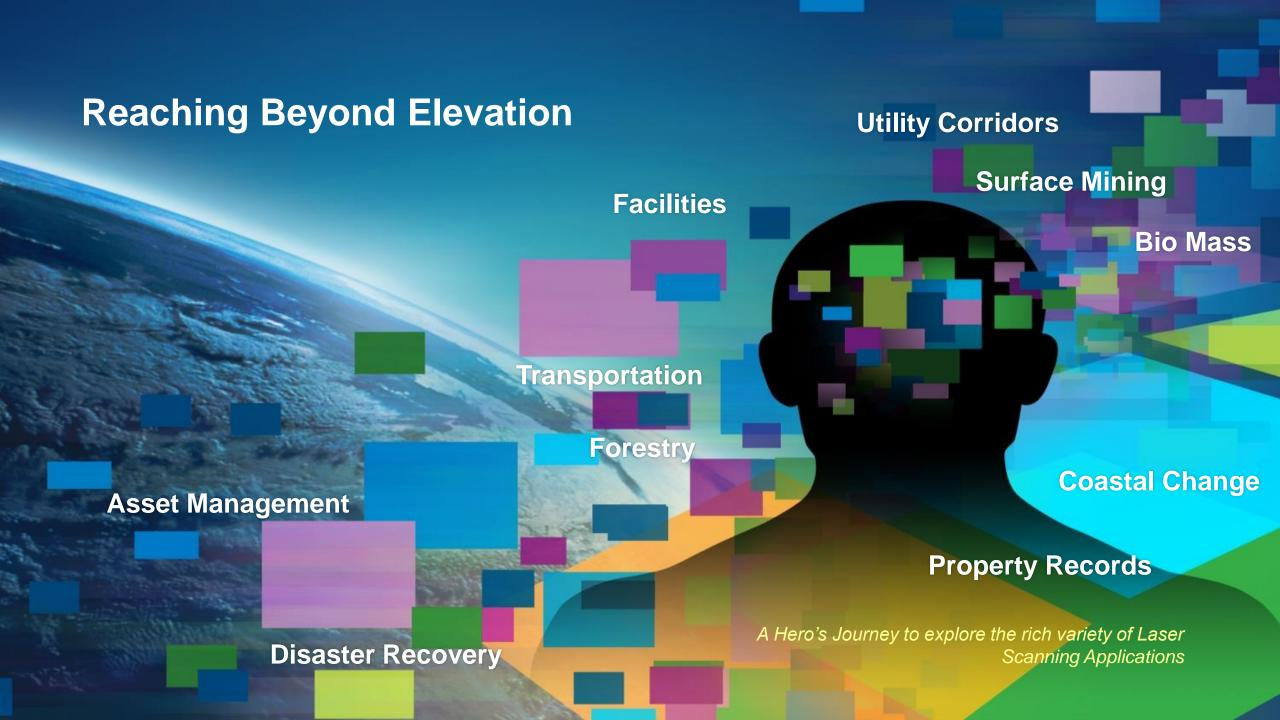
nen V Details

World Aspect Map

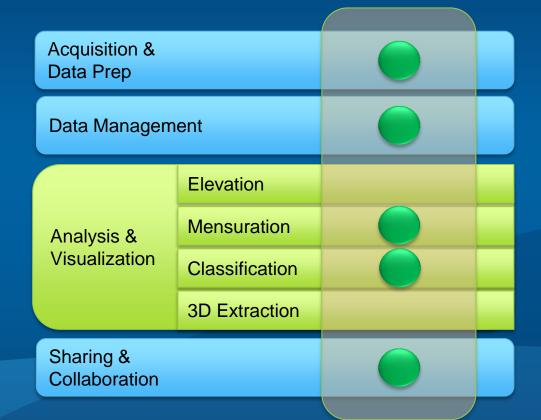
Surface aspect created from the World Digital Terrain Model (DTM) and rendered with color to indicate the orientation of the slope—North/East/South/West.

Imagery by esri
Last Modified: June 30, 2012

(0 ratings, 0 comments, 527 views)

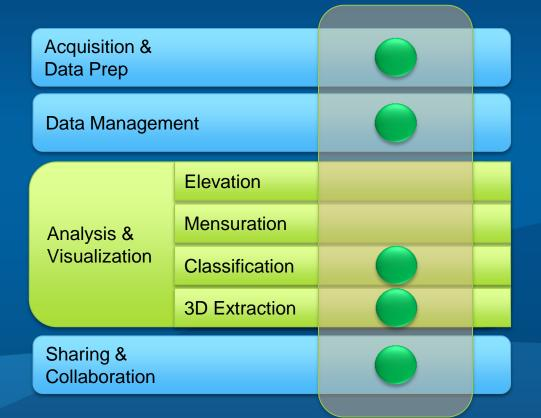



## Forestry



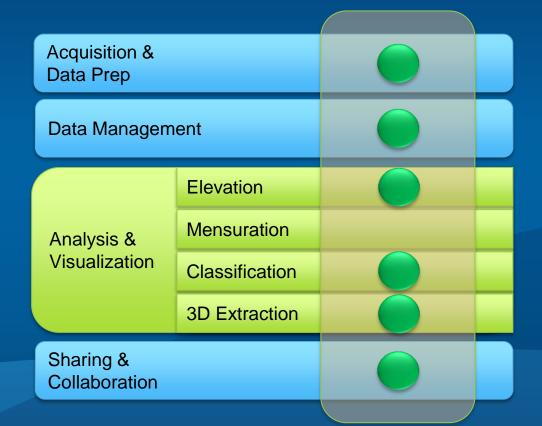



## **Facilities**



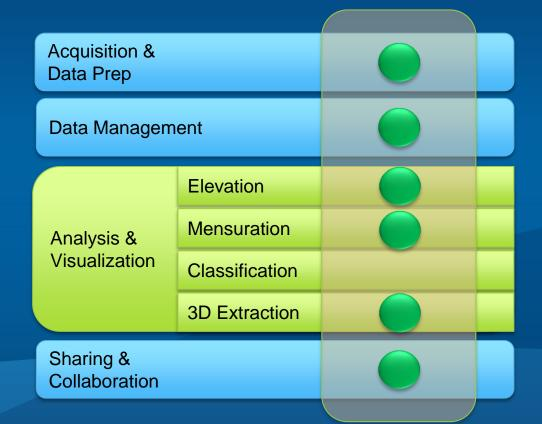



## **Utilities**





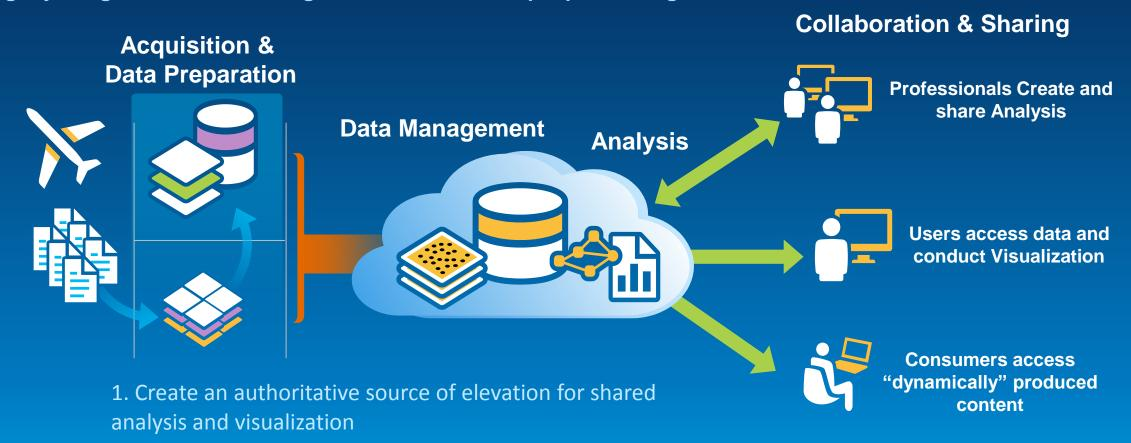
## **Transportation**





## Summary: ArcGIS Is An End-to-End Solution for Point Clouds

Tightly integrated functional segments facilitate multiple processing chains



- 2. Manage, analysis and share to maximize the value
- 3. Foster collaboration



Understanding our world.