

The following was presented at DMT'11 (May 22-25, 2011).

The contents are provisional and will be superseded by a paper in the DMT'11 Proceedings.

See also earlier Proceedings (1997-2010) http://ngmdb.usgs.gov/info/dmt/

Publishing Surficial Geologic Maps of Delaware

Lillian Wang

Delaware Geological Survey

University of Delaware







DGS Geologic Mapping

Early years (1970-1995)

```
DGS (hand-colored paper map mockup) printing co. (cartography/mechanicals/prints map)
```

Transition years (2000-2003)

```
DGS (digital geology polygons/text) printing co. (cartography/mechanicals/digital files/prints map)
```

Modern years (2004-present)

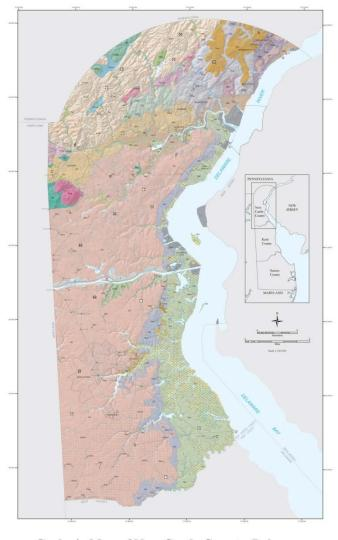
```
DGS (cartography, digital map) printing co. (prints map)
```

Delaware DataMIL

http://datamil.delaware.gov

- Boundaries (state, county, municipal)
- Water Features (NHD)
- Transportation (centerline)
- Elevation (2 ft contours)
- County Parcels
- Geodetic Control
- Surface Cover
- Geographic Names
- Aerial Imagery

DELAWARE GEOLOGICAL SURVEY University of Delaware, Newark John H. Talley, State Geologist



Geologic Map of New Castle County, Delaware

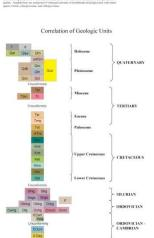
by

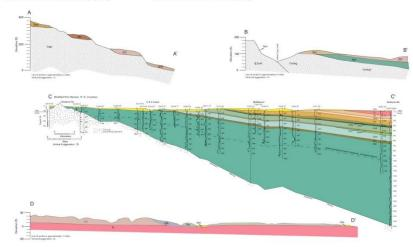
Kelvin W. Ramsey

2005

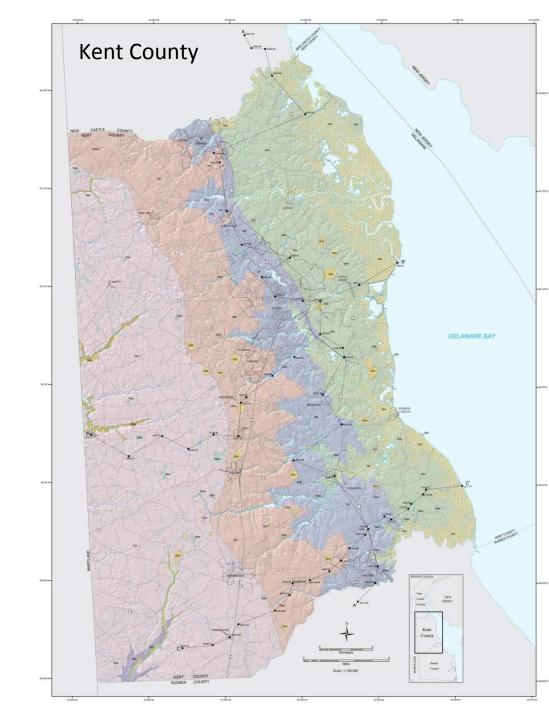
Descriptions of Map Units

COASTAL PLAIN (cont.)





New Castle County



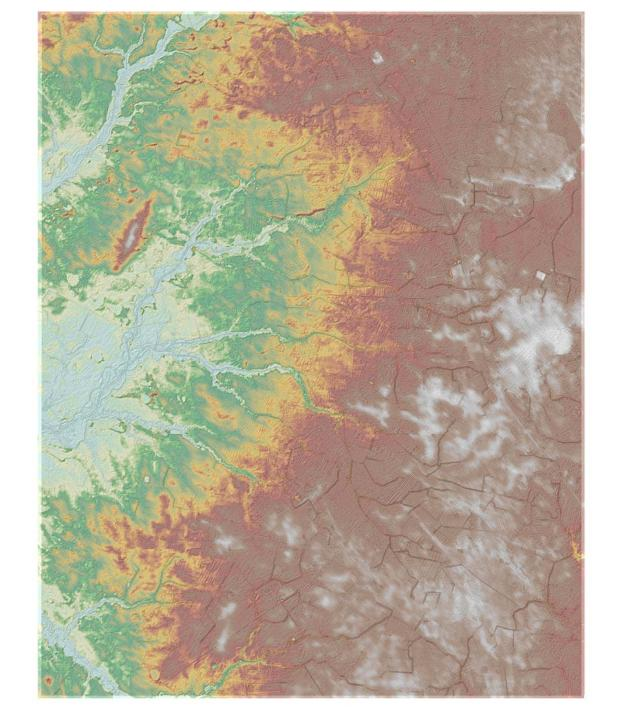
Georgetown Quadrangle swiss hillshade method

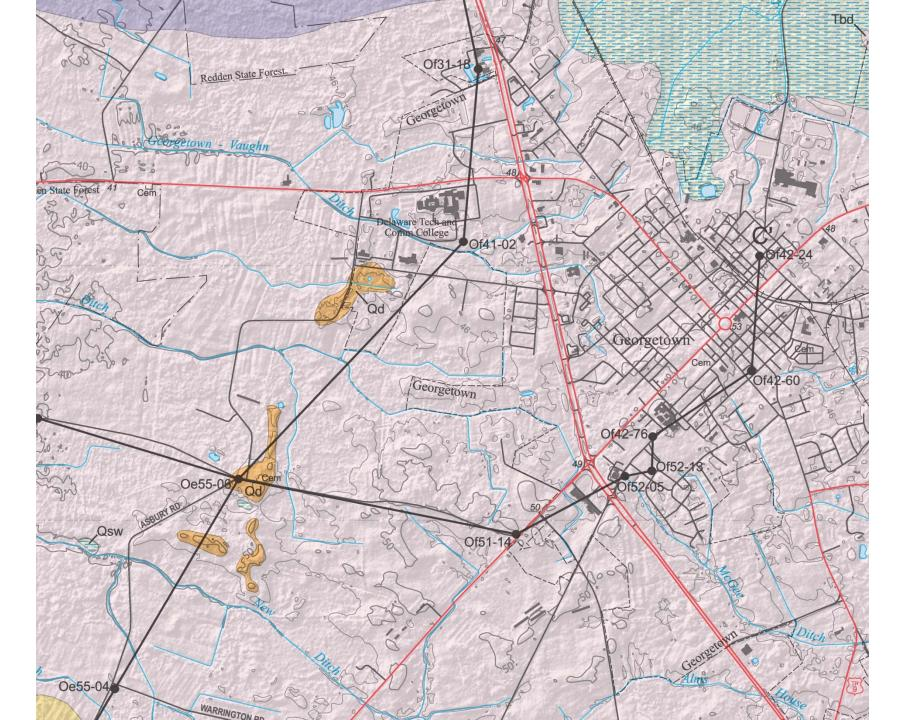
- ESRI Spatial Analyst
- LiDAR DEM
- hillshade

Final display datasets


- LiDAR DEM
- median filter grid
- raster calculator grid

http://mappingcenter.esri.com
Search "swiss hillshade 2007"

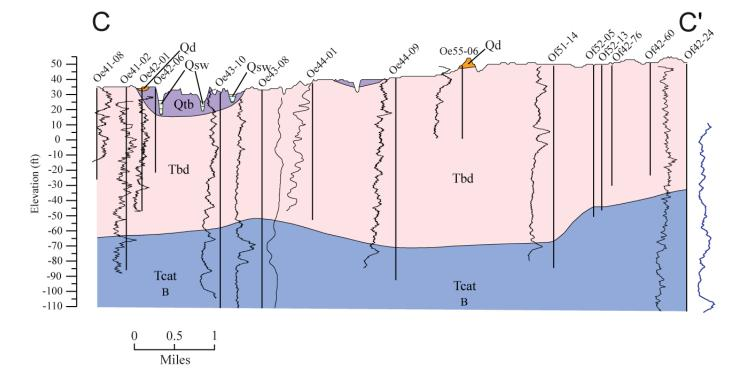




hand drawn cross section

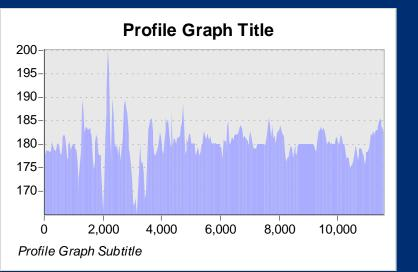


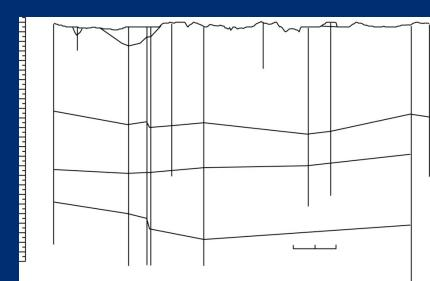
digital cross section

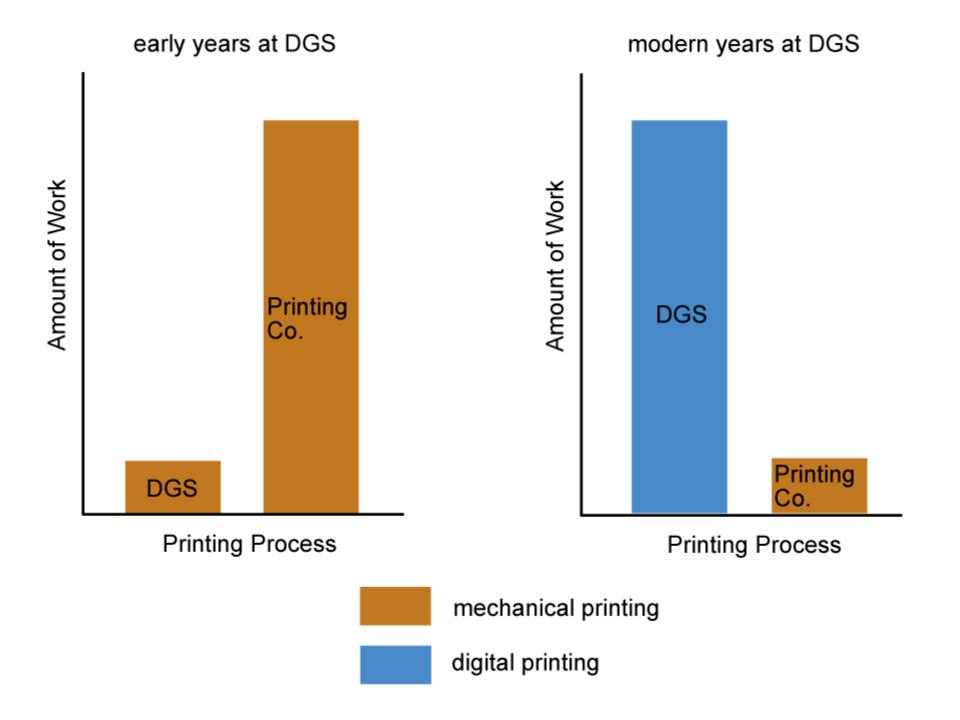


Digital Cross Sections

- ArcMap 3D Analyst
 - (well locations, DEM)
- Profile Graph exported as data table
- Data table imported to Grapher
- Cross-section figure is exported to Adobe Illustrator







My office for a day



