

The following was presented at DMT'11 (May 22-25, 2011).

The contents are provisional and will be superseded by a paper in the DMT'11 Proceedings.

See also earlier Proceedings (1997-2010) <a href="http://ngmdb.usgs.gov/info/dmt/">http://ngmdb.usgs.gov/info/dmt/</a>

## **Global Data Access for Mining (GDAm) Showcase**

## Willy Lynch ESRI Energy & Mining Industry Team May, 2011





# ArcGIS 10 — A Complete System



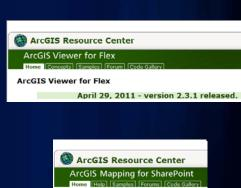
# Mining Patterns Core enterprise functions



Accurate Data for Scientifically Defensible Decisions

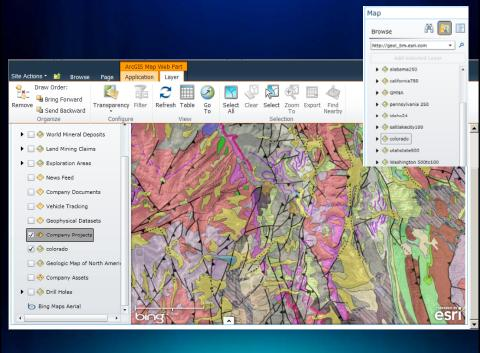
**Web Development Options** 





Version 2.0 is now available!

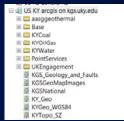




## Security on your web servers









Most State & Federal Agencies (eg. USGS, KY & AZ are open but not configured for cross domain access)

Some are Secured, by design? Or by IT default (eg. WA)

# Security on your web servers

### HELP From ESRI:

 $\label{lem:http://resources.esri.com/help/9.3/ArcGISServer/apis/Flex/help/Default\_Left.htm\#CSHID=references\%2Fusing\_crossdomain\_xml.htm$ 

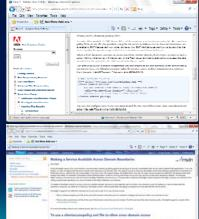
#### **HELP From ADOBE:**

http://livedocs.adobe.com/flex/3/html/help.html?content=security2\_04.html#139879

#### HELP From MICROSOFT:

http://msdn.microsoft.com/en-us/library/cc197955(VS.95).aspx





## **Questions?**

Willy Lynch, ESRI Energy-Mining Industry Team Denver, Colorado 303-449-7779 ext 8269

wlynch@esri.com

