

The following was presented at DMT'11 (May 22-25, 2011).

The contents are provisional and will be superseded by a paper in the DMT'11 Proceedings.


See also earlier Proceedings (1997-2010) http://ngmdb.usgs.gov/info/dmt/

Final Results from 2010 Digital Field Mapping Technology Survey

Jennifer E. Athey

Alaska Division of Geological & Geophysical Surveys

July 7, 2011



Digital mapping is defined as using a computer or personal digital assistant (PDA) to show and record information that has traditionally been recorded on paper, whether on note cards, in a notebook, or on a map.



Communication in the Geologic Community is key to Advancing Digital Geologic Field Mapping

http://en.wikipedia.org/wiki/Digital_geologic_mapping

Wikipedia as a resource

- Easy to access and edit by anyone
- Language is free of jargon or defined
- Information is well documented



0000

http://list.state.ak.us/soalists/geomapping_technology/jl.htm

Why a listserv?

- Will promote conversation and networking
- Easy and fast to use
- Information will be up-to-date
- Open membership

2010 survey results - satisfaction

Hardware



- 37% were satisfied, 43% were satisfied with reservations
- Geologists satisfied with their digital mapping use:
 - 48% like PDAs
 - 23% like laptops 16% like tablet PCs
 - 13% like tablets
- 20% were unsatisfied
- 78% of geologists not satisfied with their digital mapping hardware are using PDAs
- Unsatisfied digital mappers are twice as likely to experiment with smart phones as mapping devices

Software

- 39% were satisfied, 38% were satisfied with reservations
- Geologists satisfied with their digital mapping software are using a variety of products: 74% are using ESRI products, with ArcPad the most popular at 46%
- 23% were unsatisfied
- 55% of digital geologic mappers who are unsatisfied use ArcPad
- 44% listed increased software ease-of-use, documentation, and support as the best way to improve their digital mapping system

2010 survey results - interest in digital technology

DGGS surveyed the geologic community regarding their interest in digital geologic mapping and the current technology being used. The e-mail survey went out to over 1,250 organizations (university geology departments, state and national geological surveys, and the private sector) with a ~13% response rate.

82%

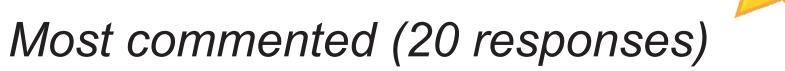
of geologic organizations/geologists want to or already use computers to map in the field



Unsolicited Responses from Universities

- A significant number of universities felt that undergraduate students should not have access to digital mapping equipment while learning the basics of field mapping (8%)
- Many universities already use digital mapping in undergraduate classes or student research (18%)

Digital Mapping Wishlist



- 1. Increase software ease-of-use, documentation, and support
- 2. Decrease cost of system
- Make hardware with integrated GPS or better GPS
- 3. Make hardware lighter
- 4. Increase screen size (from PDA users)
- 5. Hardware becomes obsolete too fast
- 6. Hardware needs to be ruggedized Battery life needs to be longer
- 7. Write more Mac-compatible software
- 8. Faster processors and video cards Better screen visibility Embedded photo capability, better camera
- 9. Voice recognition

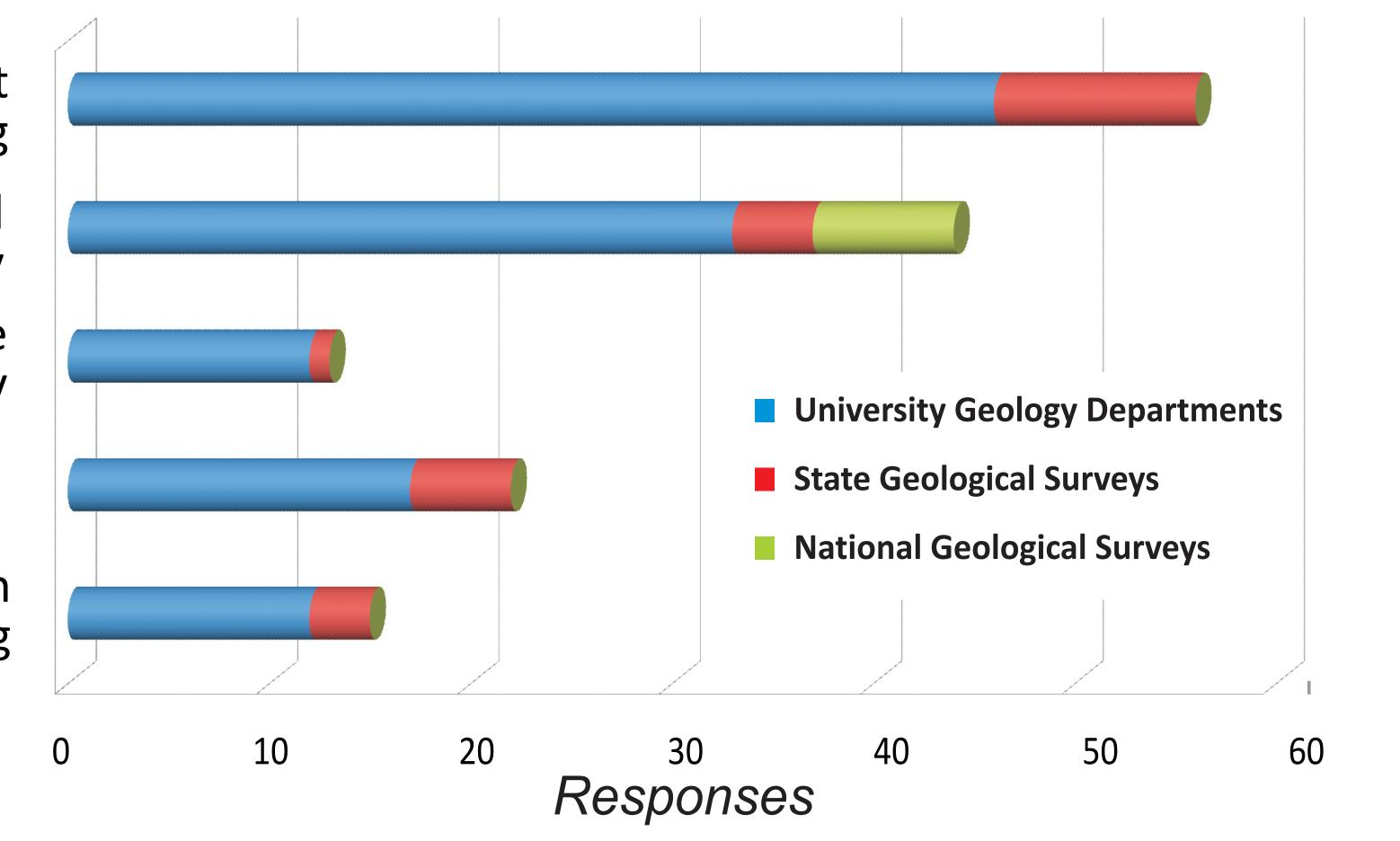
Embedded sketch capability Least commented (2 responses) Interested to start digital mapping

Collecting traditional geologic data digitally

Collecting reconnaissance geologic data digitally

Collecting point data digitally

Not interested in digital mapping



2010 survey results - technology being used

GIS Software Responses

ESRI ArcPAD: 35 ESRI ArcGIS: 18

Other programs: 25

For Tablets, TabletPCs, Laptops

BGS SIGMA Mobile ArcView

BeeGIS

GeoMapper/PenMap Grass

Geovectra (Chile) "GVMapper" Move - Midland Valley AutoCAD Map Ortelius (for Macs)

For PDAs Trimble TerraSync

OziExplorer

Phone apps GeoPaparazzi (Android) eGeo Compass (Android)

Maps (iPhone) Field Assets (iPhone) My Maps (iPhone)

Hardware Responses

PDAs: 34 ruggedized, 17 non-ruggedized



Laptops: 8 ruggedized, 11 non-ruggedized



4 non-ruggedized

Phones: 7 non-ruggedized

Tablets: 8 ruggedized,



TabletPCs: 2 ruggedized, 4 non-ruggedized

Examples pictured from top to bottom: Trimble Nomad, http://www.trimble.com; Dell Latitude E5420, http://www.dell.com;

Itronix Duo-Touch II, http://store.apple.com; Lifebook T730, http://store.shopfujitsu.com.





The Alaska Division of Geological & Geophysical Surveys (DGGS) collects, analyzes, and publishes geological and geophysical information in order to inventory and manage Alaska's natural resources and mitigate geologic-hazard risks. In 2005, DGGS began investigating the potential of digital field mapping technology to streamline data collection and processing. (Note: Software and hardware listed on this poster are not necessarily all-inclusive of those potentially capable of meeting requirements for field entry of geologic data. Brand names are examples only and do not imply endorsement by the State of Alaska.)

Metadata

Created by: Jennifer E. Athey (jennifer.athey@alaska.gov) Reviewed by: James Weakland (james.weakland@alaska.gov) Review date: July 7, 2011

Published by: Alaska Division of Geological & Geophysical Surveys, Department of Natural Resources, 2011. Digital forms of this and most other DGGS publications are available on the DGGS website (http://www.dggs.alaska.gov). To purchase printed reports and maps, contact DGGS by phone (907-451-5020), e-mail (dggspubs@alaska.gov), or fax (907-451-5050).

Acknowledgments

Thank you to the American Geological Institute (http://www.agiweb.org) for sending the 2010 digital mapping survey to its university geology department e-mail list and providing comments on the survey content.

References

Athey, Jennifer, in prep., A plan and plea for increasing communication about digital geologic mapping, in Soller, D.R., ed., Digital Mapping Techniques 2010—Workshop Proceedings: U.S. Geological Survey, Open-File Report XX, presentation accessed at http://ngmdb.usgs.gov/lnfo/dmt/docs/DMT10_Athey.pdf

Athey, Jennifer, Freeman, Larry, and Woods, Ken, 2008, The transition from traditional to digital mapping: Maintaining data quality while increasing geologic mapping efficiency in Alaska: Alaska Division of Geological & Geophysical Surveys Newsletter 2008-2, 12 p., accessed at http://www.dggs.alaska.gov/pubs/id/17821.