

## **DIGITAL MAPPING TECHNIQUES 2021**


The following was presented at DMT'21 (June 7 - 10, 2021 - A Virtual Event)

The contents of this document are provisional

See Presentations and Proceedings from the DMT Meetings (1997-2021) http://ngmdb.usgs.gov/info/dmt/ This presentation provides a brief look into our experience using ArcGIS Field Maps, the new field application by ESRI. The Field Map I built is currently only shared within my organization, but you can ask for access through my email.

Overall, we like the app, and it takes the best parts of Survey123 and Collector and combined them into one so that your users don't have to download several applications. I think the Capture function of Field Maps is the most promising and fixes the complaints of capturing polygons in Collector (described here: <u>https://doc.arcgis.com/en/fieldmaps/android/help/capture.htm</u>).

Field Maps is relatively new and not fully released as of July 2021, so some of the kinks and functionality hasn't been fully fleshed out.



# ESRI ARCGIS FIELD MAPS, our experience so far

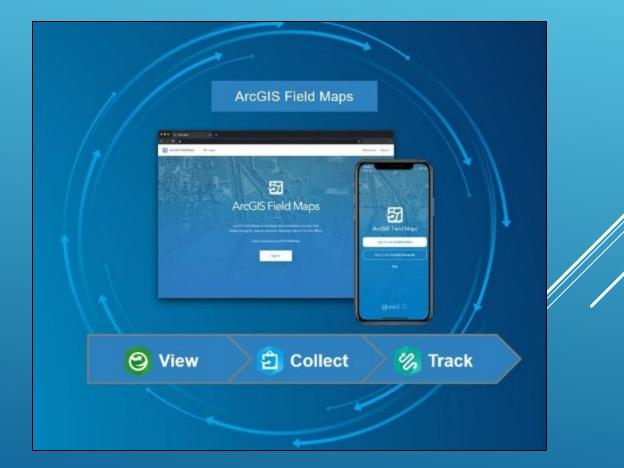
Lainey Le Blanc Geological Survey of Alabama DMT June 10, 2021 LLeBlanc@gsa.state.al.us



### ANOTHER ESRI APP? 'the all-in-one app for fieldwork'

- Last Summer 2020 (beta), Phase I released Fall 2020
- Map based
- Smart forms

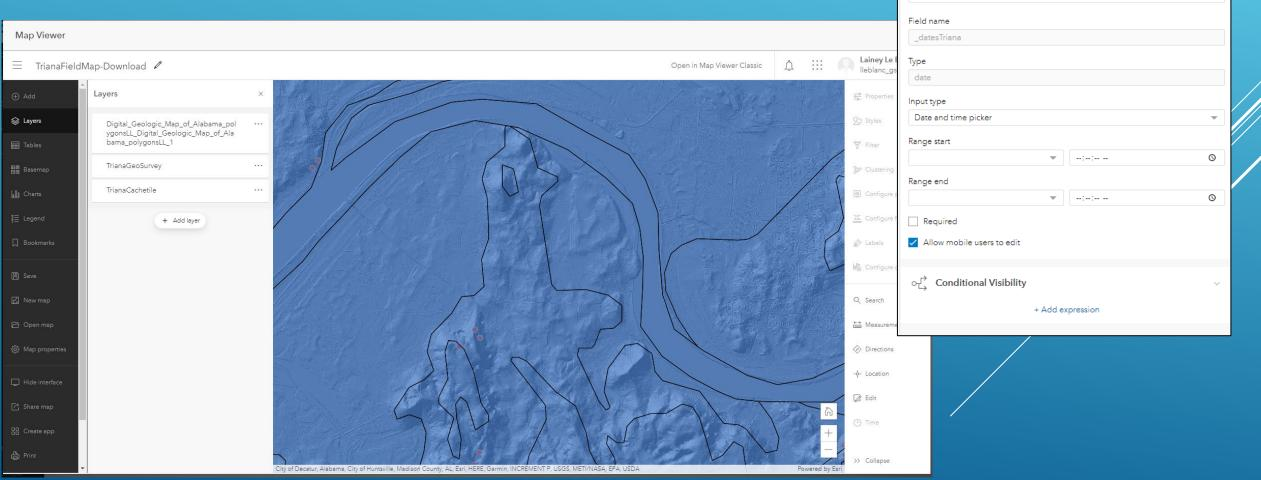
	Old application	Functionality
0	Explorer	Explore maps
Ð	Collector	Collecting data
Ø	Tracker	Tracking positon
$\otimes$	Navigator	Navigation
C	Workforce	Tasks creation and management



### FIELD MAPS

- Configure maps in ArcGIS Online OR
- Field Maps web application:

#### https://www.arcgis.com/apps/fieldmaps/



Properties

Display name

Description

Date

Formatting

 $\times$ 

### DATA PREP FOR WEBMAP

- Im Lidar Multidirectional Hillshade
- Generate Tile Cache
- t = C + c + c + 1 = 0 = f

	🗌 🧕 ALGeoSurvey	Feature Layer (hosted)	C Starkville Oungham compared o Atlanta
🔨 Generate Tile Cache Tiling Scheme	FieldAppsGeoSurvey_fieldworker	Feature Layer (hosted, view)	TUE caloosa Portes MISSISSIPPI Macon o
Input Data Source	☐ 🗎 FieldAppGeoSurvey	Form	Columbus OR
Output Tiling Scheme	TrianaGeoSurvey_stakeholder	Feature Layer (hosted, view)	GE Ration al Earl, HERE, Garmin, FAO, NOAA, USGS, EPA, NPS Powered by Earl
Generation Method			Lat: 33.29626 Lon: -86.72903     Notes:     [         [         [         [
Scale	+ ~		Picture: Select image file
OK Cancel Enviro	onments << Hide Help		Submit

TrianaGeoSurvey

Date

6/4/2021

Point Type

Springs

+ Find address or place

editable layer for Triana field maps

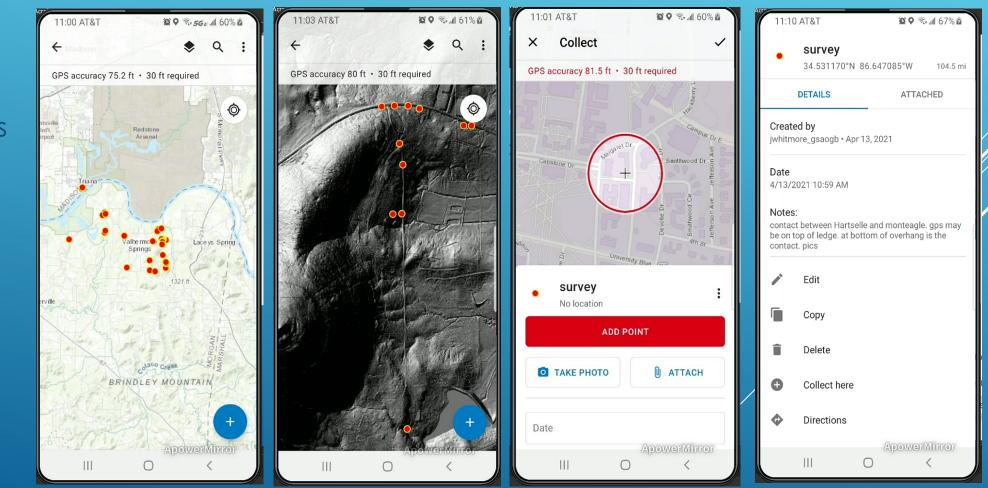
Q

面

TrianaFieldMap 🥒	Overview	Usage	Settings	
Edit thumbnail           Basemap for export in ESRI Field Maps, Triana Quadrangle         P Edit	Open in M	Open in Map Viewer Classic 🛛 🗸 🗸		
Web Map by lleblanc_gsaogb	Open	Open in ArcGIS Desktop 🗸		
Created: Nov 30, 2020 Updated: Dec 2, 2020 View Count: 235	C	Create Presentation		
★ Remove from Favorites	0	Open in Field Maps		
	C	Create Web App 🗸		
Description		Share		
Add an in-depth description of the item.				
Layers	Item Informat	ion	② Learn more	
TrianaGeoSurvey	E			
AlabamaGeology - Digital_Geologic_Map_of_Alabama_faults	Low		High	
AlabamaGeology - Digital_Geologic_Map_of_Alabama_dikes	🗑 Top Impro	vement: Add a lo	nger summary	
AlabamaGeology - Digital_Geologic_Map_of_Alabama_Devonian_line	Details	Details		
AlabamaGeology - arrows	Size: 34 KB	Size: 34 KB		
AlabamaGeology - Geologic Map of Alabama	*****	****		
TrianaCachetile https://arcg.is/1SnCDz	F1 ¥ 3			

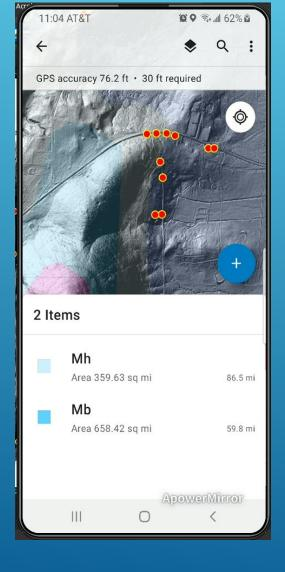
### THE MOBILE APP

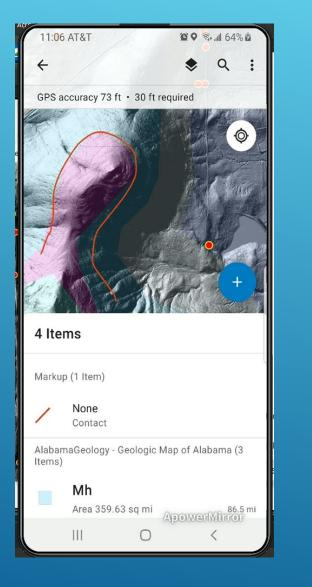
- Android and iOS
- Collect points
- Edit points
- > Attach
- View attachments
- Basemap
- Layers
- ► Legend

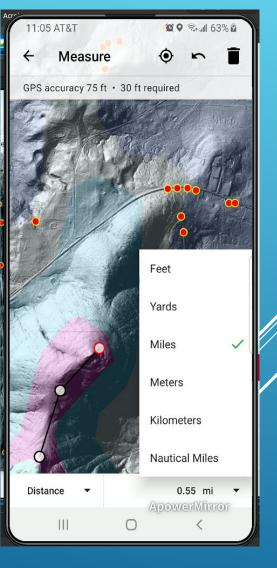


## THE MOBILE APP

- Markup
- Measure
- ► Share







## QUESTIONS?

