

DIGITAL MAPPING TECHNIQUES 2019

The following was presented at DMT'19 (May 19 – 22, 2019 - Montana Technological University)

The contents of this document are provisional

See Presentations and Proceedings from the DMT Meetings (1997-2019)

http://ngmdb.usgs.gov/info/dmt/

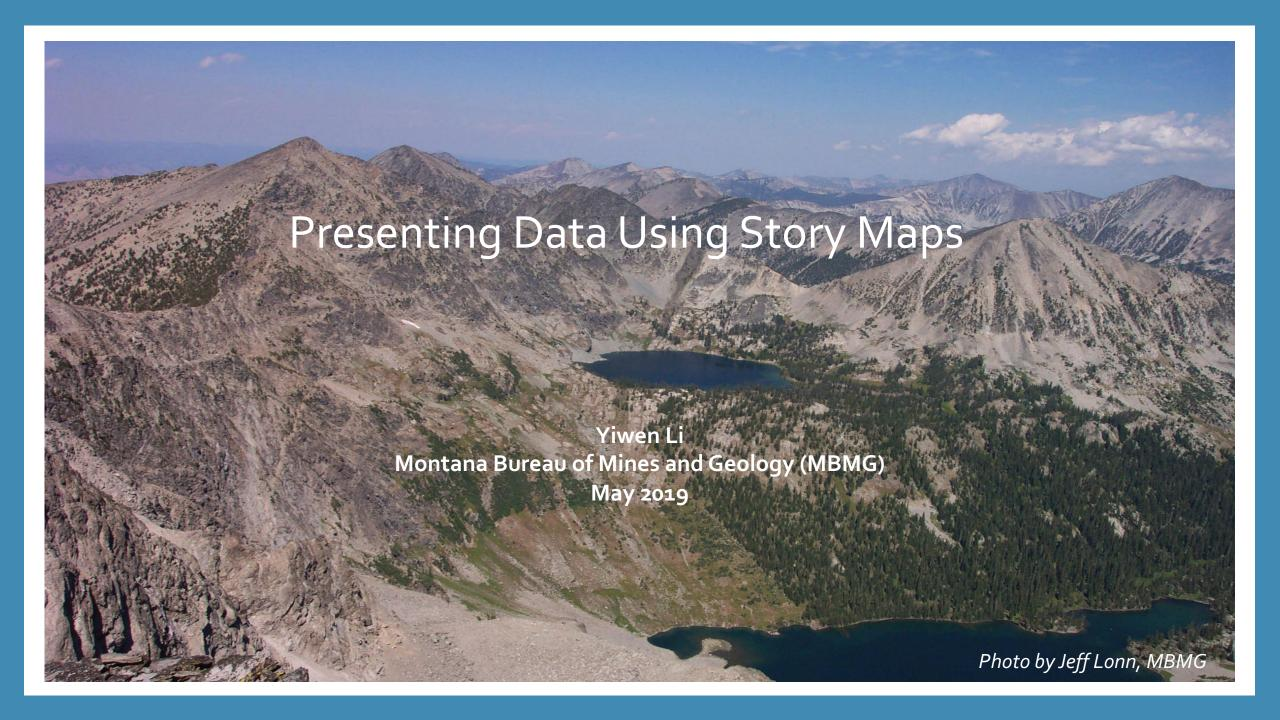
Presenting Data Using Story Maps

By Yiwen Li 1300 West Park Street Butte, MT 59701

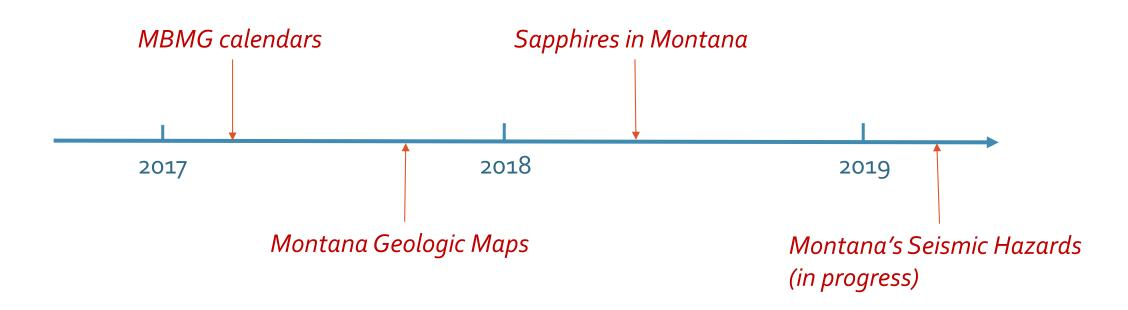
Telephone: (406) 496-4151 Email: yli@mtech.edu

Esri Story Maps are web applications that let authors tell stories using narrative text, maps, images, and/or multimedia such as videos. Authors can start with a template, upload content, customize layout, and finally publish Story Maps online.

Montana Bureau of Mines and Geology (MBMG) started to create and publish Story Maps since 2017. The purpose is to share earth science information of Montana to a wider audience. Topics of Story Maps by MBMG may range from geology to ground water, earthquakes, mineral resources, and so on. This presentation briefly describes four of the Story Maps made by MBMG as well as the challenges and concerns we've had so far.




Story Maps by MBMG:




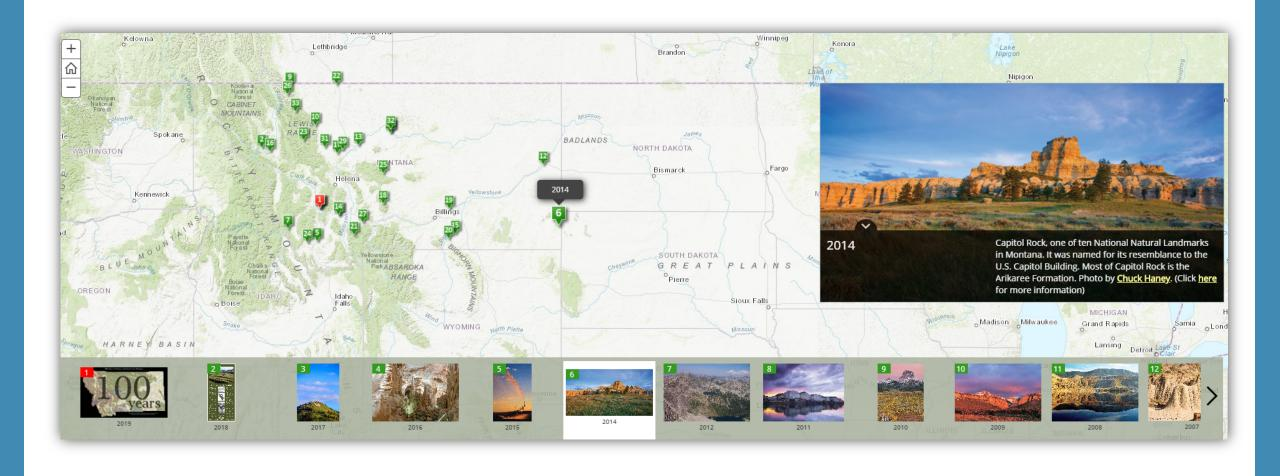
1st Story Map:

Presenting the front photos of the MBMG calendars from 1987-current year

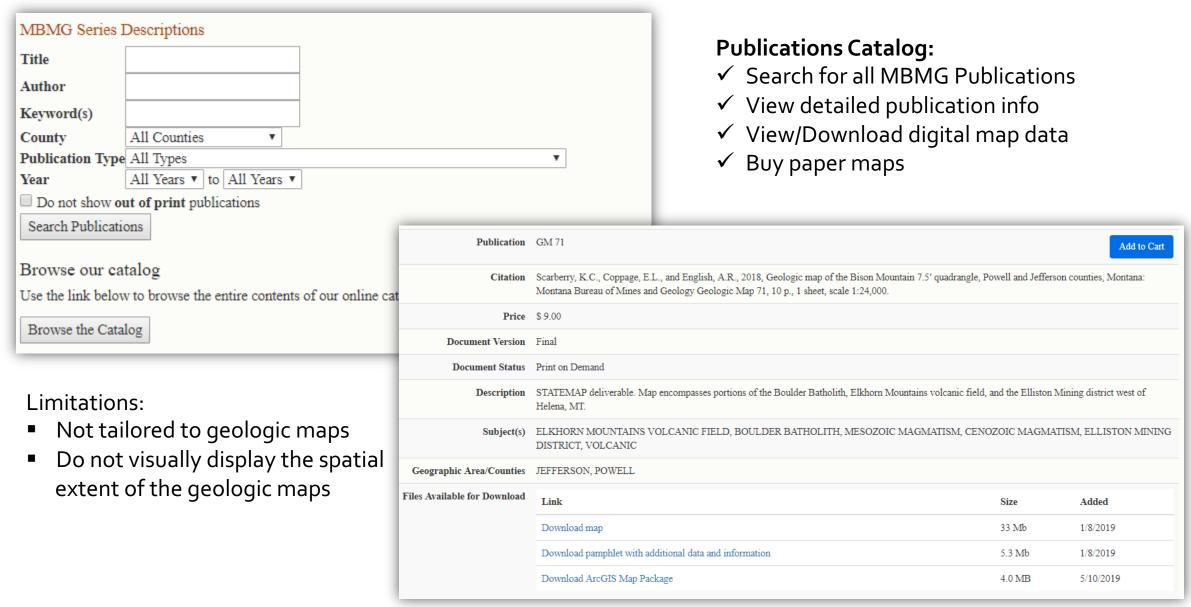
- ✓ Displaying all photos at one place
- ✓ Locating the photos on a map
- ✓ Showing photo descriptions
- ✓ Linking to PDF of each calendar



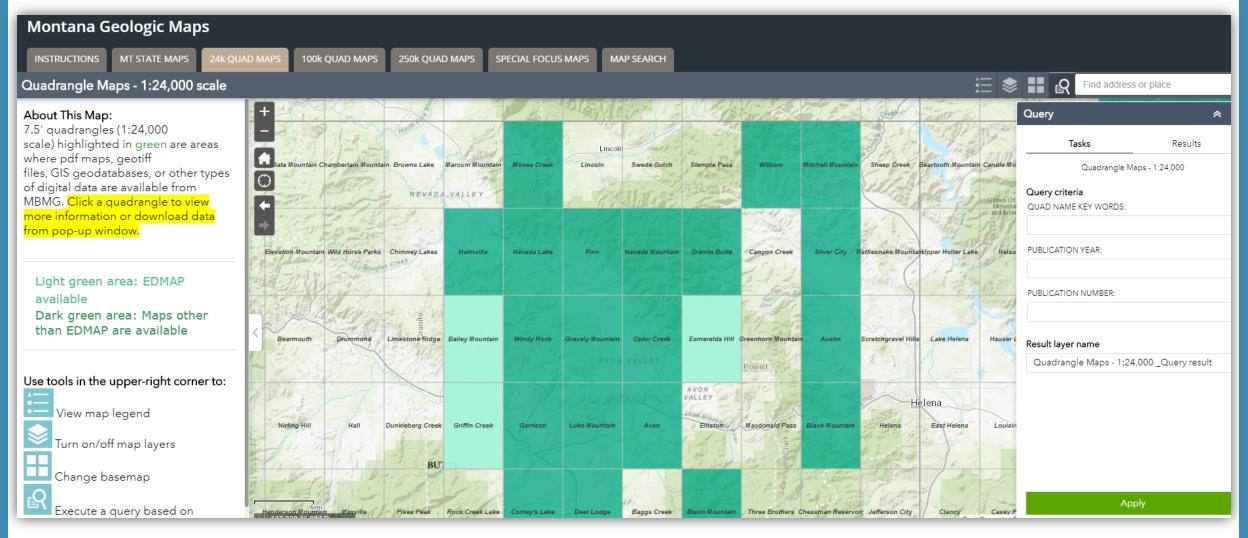




Problem: Cannot get permission to use some photos.



2nd Story Map: Montana Geologic Maps



Challenge: Make sure first-time users know how to use this app.

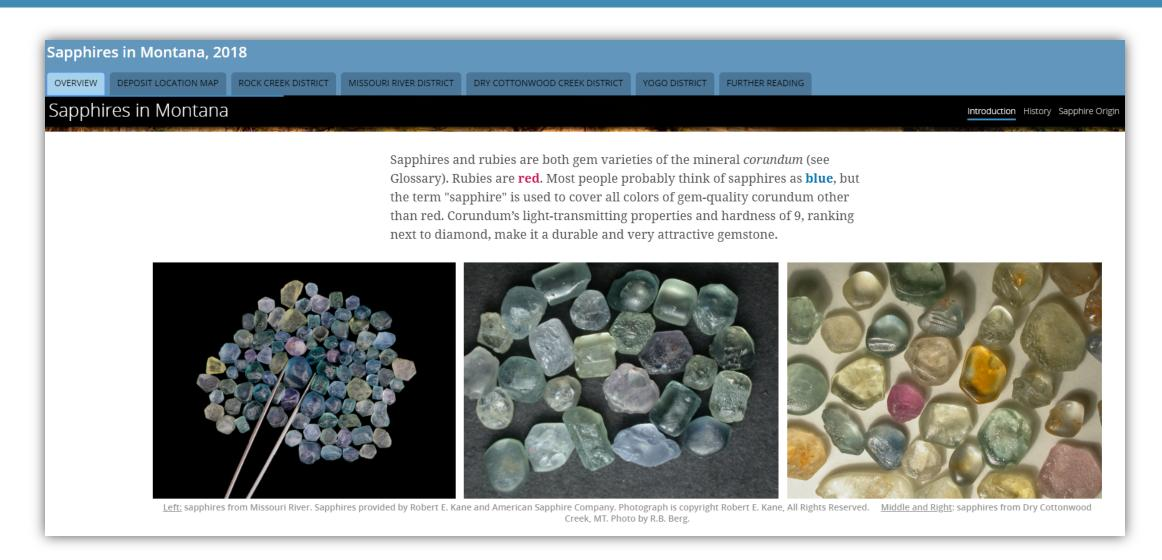
https://mbmg.mtech.edu/storymaps/GeologicMaps.html

3rd Story Map: Sapphires in Montana

	Story Map link		
Files Available for Download	Link	Size	Added
Geographic Area/Counties	DEER LODGE, GRANITE, JUDITH BASIN, LEWIS AND CLARK		
Subject(s)	SAPPHIRE, STORY MAP, MONTANA		
Description	A digital story map of the sapphires in Montana, based on the work of Dick Berg, MBMG.		
Document Status	Digital Data		
Document Version	Final		
Price	\$ 0.00		
Citation	Yiwen Li, 2018, Sapphires in Montana: Montana Bureau of Mines and Geology Digital Publication 1.		
Publication	DIGITALPUB 1		

http://mbmg.mtech.edu/mbmgcat/public/ListCitation.asp?pub_id=32024&

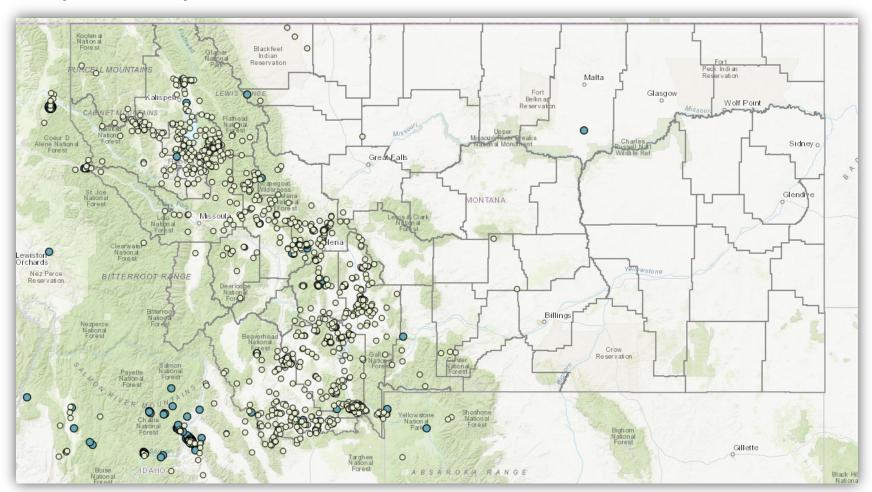
Acknowledgements: Richard Berg (Dick Berg), Brad Somers



Challenge: I had very limited knowledge of gems.

https://mbmg.maps.arcgis.com/apps/MapSeries/index.html?appid=11c1f93eb77244bo85f5bbd41fb2eaff

4th Story Map: Montana's Seismic Hazards By Mike Stickney, Yiwen Li



Earthquake Monitoring:

- ✓ Earthquake maps
- ✓ Seismograph stations
- ✓ Seismic data analysis
- ✓ Data archival

2401 earthquakes monitored in and near Montana in 2015; 235 of them had a magnitude >= 2





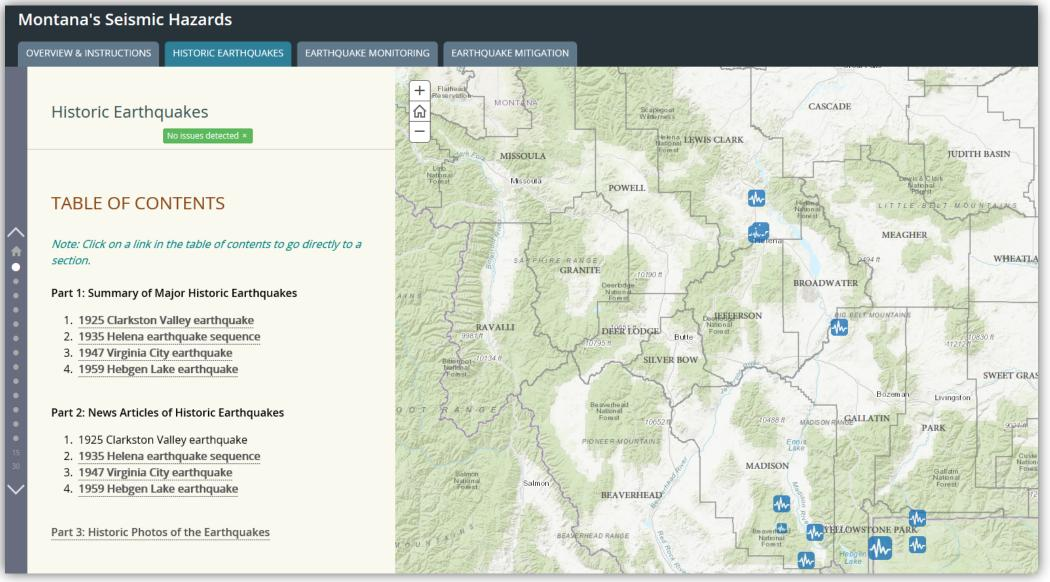
Historic Earthquakes:

- ✓ Historic news articles
- ✓ Historic photos

Challenge: How to display a large number of historic news articles and photos?



Story Map Draft



Using Story Maps – Advantages and Drawbacks

Advantages:

- Easy to create
- Various templates
- Can be viewed on PCs, mobile phones, and tablets.

Drawbacks:

- Sometimes need to explain the term "Story Map" to my colleagues and audience
- May need instructions showing general users how to use the story maps
- How long will ESRI keep supporting Story Maps?

