

DIGITAL MAPPING TECHNIQUES 2023

The following was presented at DMT'23

av 21 - 24, 2023

The contents of this document are provisional

See Presentations and Proceedings from the DMT Meetings (1997-2023)

http://ngmdb.usgs.gov/info/dmt/

Developing, Maintaining, and Publishing Documentation Standards



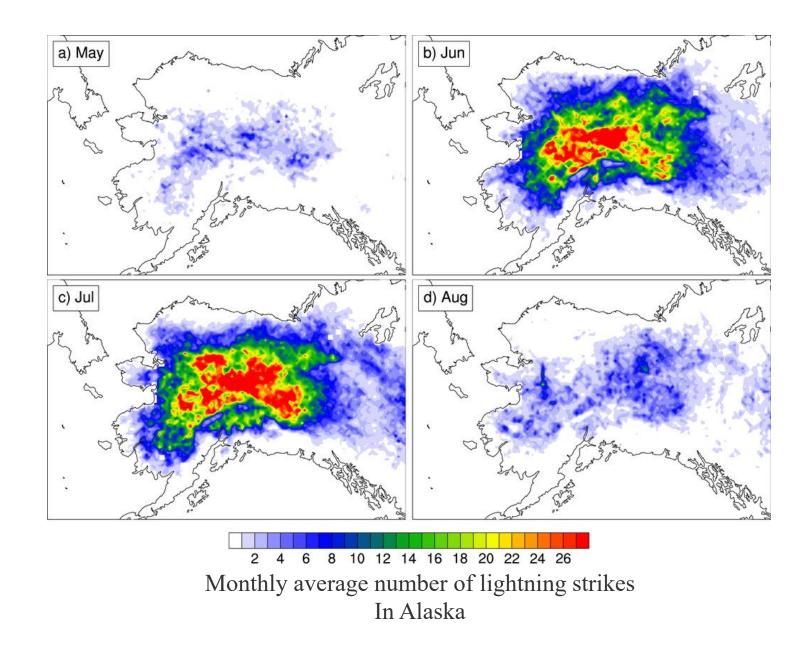


DMT 2023 21-24 May 2023

Mike Hendricks, Amy Macpherson

Alaska Division of Geological & Geophysical Surveys 3354 College Rd, Fairbanks AK 99709





Lightning Variability in Dynamically Downscaled Simulations of Alaska's Present and Future Summer Climate https://journals.ametsoc.org/view/journals/apme/59/6/JAMC-D-19-0209.1.xml

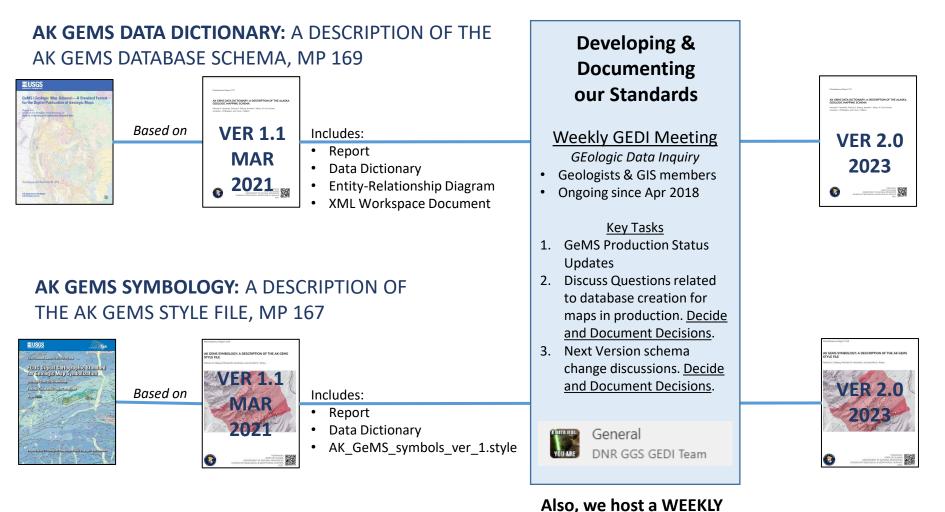
Documentation: Information that describes the product to the people who develop, deploy and use it.

Some Types

	Goodness			
In Peoples Heads	Internal Official	Mall actablished		
Somewhere on Paper	Standards	Well established Online	Officially Published	
Somewhere in a file	Well known Useful Documents	Dynamic Standards	Standards (Static)	
	Easy			

AK DGGS Foundational Published Standards

Provides AK DGGS and others a reviewed, agreed upon, authoritative reference & guide Decreases confusion and increases efficiency



GIS Tips and Tricks Session

AK DGGS Future Published Standards

In Production, Summer 2023

• AK GeMS Geologic Mapping System, MP XXX

Alaska DGGS geologic mapping system (poster) https://dggs.alaska.gov/pubs/id/30864

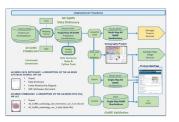


Desired

- AK GeMS Data Producers Guide
- Others?

Key question in all of this:

What standards will be worth the effort to Publish?



Some AK DGGS Internal Documentation

MS Teams Documents

- AK GeMS GEDI Meeting Notes
- AK GeMS Production Workflow
- AK GeMS Production Workflow Tasks
- AK GeMS FAQ
- AK GeMS MM Key Tasks
- Ver 2 Suggestions & Ver 2 draft documents
- AK GeMS Geodatabase Packages Supporting Files
- A bunch of ephemeral and/or forgotten documents, some of which need to be consolidated into official standards

AK GeMS DBs in Production Planner App in MS Teams

	n Preduction/In Conversion					General by Bucket - Hiter - List B										
		3. Map Apprevals	4-5. Map & Data Pub Prep	6-8-7. Quelity Centrel (Mile)	8. Metadata (Simone)	9 Packaging (Miler)	10 Publish (Simone)	TI Level into MM DB (Pedro)	12 Salamit to US65							
	Add task	+ Addtask	+ Add task	+ Add teck	+ Add test	+ Add task	+ Addamk	+ Add tesk	+ Add task							
10	ner Delvester Pr 202 Clarboar	RCGARECT Nov Mapping Pavlot		Digital accuration construction Generative processing accurate acc		Digital Tak During 11 COnservations Grant Deliverable PV 2022 Statement			ACOUNT 1.1 COLLEGE DAY							
nger May 25 T00	circle mining district surficial Na # 8 95 22 Noceanic crick mining district surficial catalas UR. Man. (Very Links org. Yoliocold 2014 Name: Surficial geologic map of the Cards.	OC companies stady 09 km 234 Canto nost Geologist Oranophur 7 Milythomas <u>receit formaticular (OC)</u> Data Last One.		ne faithanks surficial Note 18 2011 4 Notemen in Annuaries, surficial Casalon UNL Memory-advance-products 20142 Nome: Surficer geologic map of the		 salcha river pogo surficial Puis # 8 2000 10 Notemer califa.news pogo.surficial citasas tos: Minor (Surficial geslogic mag of the Salch) 			Digital (CONVERSON) Over Dever O Geologic Map of Alexia SM 334 (size Million Map)							
	05/4004	D Der 😕		0 1914004 🛞		S 10/14.0324			C systam							
Here Mapping TOWAR	All Long Carlos AL Carlos 11 WHERCOM Bran Deliverator all Inny, seefed all (PR 12-0) Rate Fit Carlo Carlos - Carlos	Dehalden Port Mayerg Dehalden Poper 10:195 delaget taxt des Laat Any Carryophy Any		Contraction Michaelte Michaelt					At Gent 11 (2019/88504) C Expectance 05. Improvement on the second of the Date of the Second of the Second of the Second of the Date of the Second of the Second of the Date of the Second of the Second of the Second of the Date of the Second of the Second of the Second of the Date of the Second of the Second of the Date of the Second of the Second of the Second of the Date of the Second of the Second of the Second of the Date of the Second of the Second of the Second of the Date of the Second							
K GeMS 3.1 New Mapping	Menulation disks to Velocity 2001 recourse of two Autorial completion Datase NaData (Degewa) NaD27	0 M (8 (8)		0 te 🕢 🛞 🛞					۵							
er Compilation	• @								() Dei							
n of Big Rend, Northup, A	05/42024															

